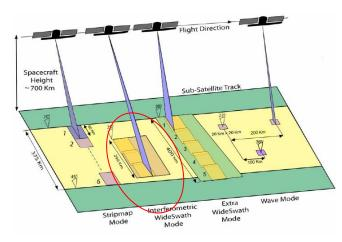
# Observing the Mediterranean sea surface during storms with Copernicus High Resolution satellites

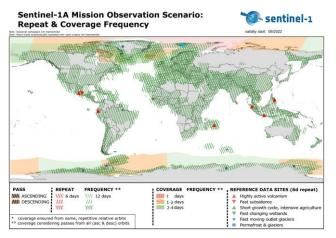
Alexis Mouche (Ifremer), Romain Husson (CLS), Frédéric Nouguier (Ifremer), Nicolas Rascle (Ifremer), Aurélien Colin (CELAD), Quentin Febvre (Ifremer), Bertrand Chapron (Ifremer), Arthur Avenas (ESA), Lisa Maillard (Ifremer)



- Background and motivations
- Sentinel-1 Rain rate and Ocean surface wind vector
- Sentinel-1 & Sentinel-2 Ocean surface waves

#### European SAR Constellation : Sentinel-1





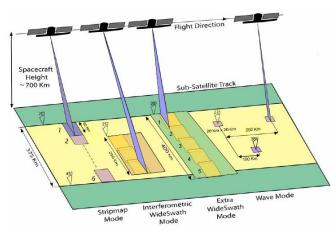
Constellation of 2 satellites carrying C-Band SAR

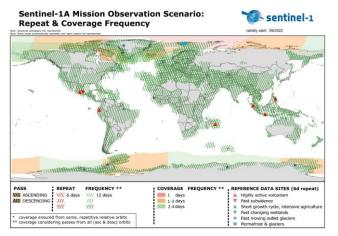
- Sentinel-1A 04/2014 ...
- Sentinel-1B 04/2016 12/2021
- Sentinel-1C 2024 (TBC)
- Sentinel-1D 2025 (TBC)

Mediterranean Sea is covered with SAR acquisition performed in IW modes. Polarization used is VV+VH. Swath width is 250 km. Resolution is about 5mx20m

Level-2 Copernicus/ESA products only includes Ocean Surface wind vector (1km)

#### European SAR Constellation : Sentinel-1





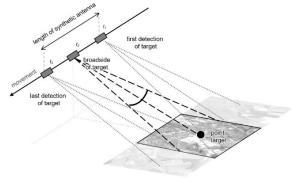
Constellation of 2 satellites carrying C-Band SAR

- Sentinel-1A 04/2014 ... -
- Sentinel-1B 04/2016 12/2021 -
- Sentinel-1C 2024 (TBC) \_
- Sentinel-1D 2025 (TBC)

Mediterranean Sea is covered with SAR acquisition performed in IW modes. Polarization used is VV+VH. Swath width is 250 km. Resolution is about 5mx20m

Level-2 Copernicus/ESA products only includes Ocean Surface wind vector (1km)





As the satellite moves forward, targets are detected multiple times by the radar beam.

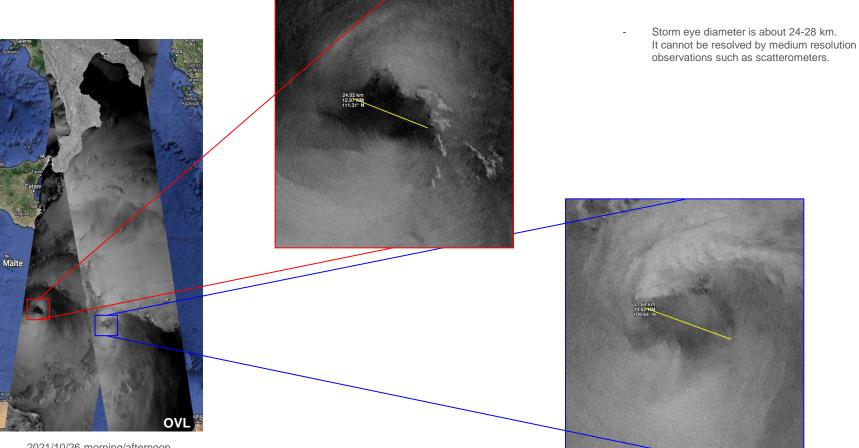
The time available to synthesize the aperture and achieve the high resolution can be split to produce several sub images at a lower resolution and corresponding to different acquisition times (0.1sec) : the looks.

Both high resolution and looks are used to derive geophysical products over Oceans.

Compared to scatterometers, SAR has one single antenna.

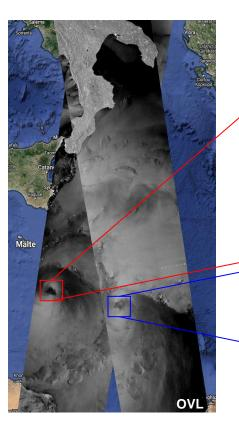
Figure 12: Principle of the synthetic aperture radar (SAR)

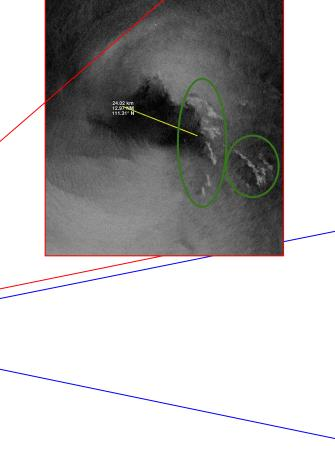
Co-existence of signatures at multi-scale and from different phenomena (Sentinel-1)




2021/10/26 morning/afternoon

Co-existence of signatures at multi-scale and from different phenomena (Sentinel-1)






- Storm eye diameter is about 24-28 km.
  It cannot be resolved by medium resolution observations such as scatterometers.
- Signature of strongest rainfall are detected. It cannot be resolved by medium resolution observations



2021/10/26 morning/afternoon

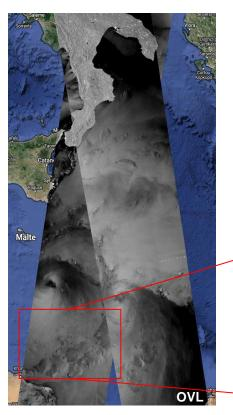
Co-existence of signatures at multi-scale and from different phenomena (Sentinel-1)



Downdrafts reaching the surface can be

-

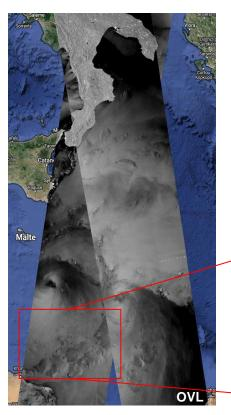
Co-existence of signatures at multi-scale and from different phenomena (Sentinel-1)




Downdrafts reaching the surface can be observed in rain bands swirling around the eye Characteristics (orientation, size) of rolls in the Marine Atmospheric Boundary Layer can be observed

2021/10/26 morning/afternoon

Co-existence of signatures at multi-scale and from different phenomena (Sentinel-1)




2021/10/26 morning/afternoon



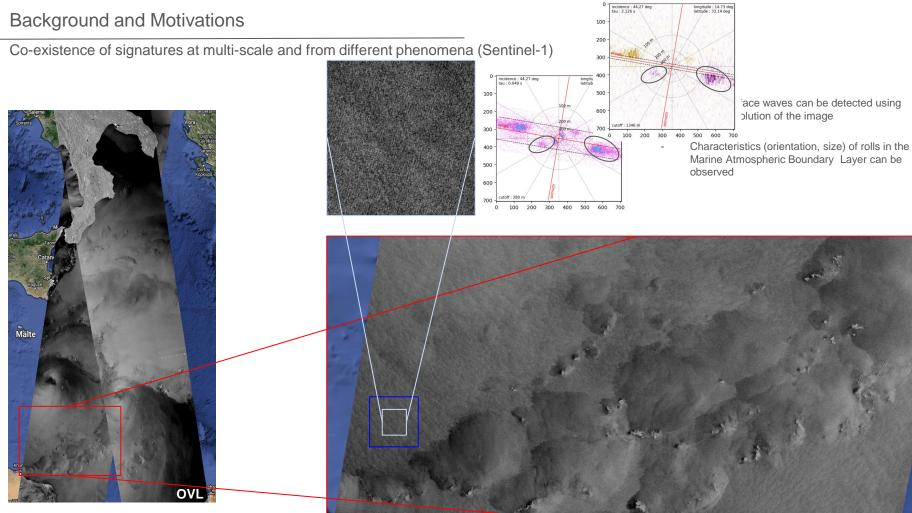
Ocean surface waves can be detected using the full resolution of the image

Characteristics (orientation, size) of rolls in the Marine Atmospheric Boundary Layer can be observed



-

\_




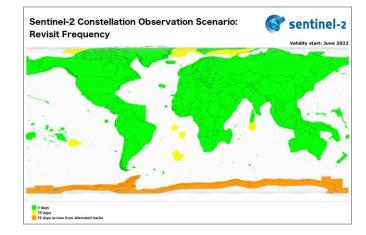
2021/10/26 morning/afternoon

#### Objectives

- Provide a joint estimate of sea state parameters and ocean surface wind field at high resolution (~1-5 km)
- Rain detection (~100 m)
- Characterize storms
  - From wind field
    - Storm centre location and storm eye geometry
    - Storm size
    - Identify frontal structure
  - From texture analysis
    - Map atmospheric conditions
  - From waves
    - Characterize distribution of waves energy, direction and wavelength with respect to storm properties (translation speed and wind structure)
- Investigate the potential of using other SAR missions

#### European SAR Constellation : Sentinel-2





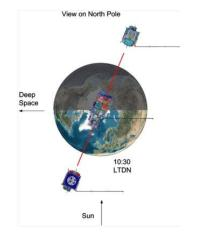
Constellation of 2 satellites carrying optical instruments (multi-spectral imaging)

- Sentinel-2A 06/2015 ...
- Sentinel-2B 03/2017 ...
- Sentinel-2C (TBC)
- Sentinel-2D (TBC)

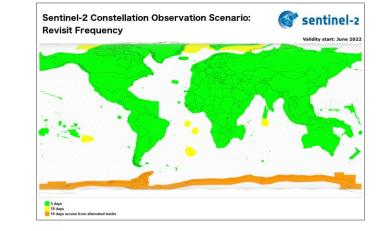
Mediterranean Sea is covered with Sentinel-2 acquisition producing images with a field of view of 290 km;

There is no Copernicus/ESA Level-2 products for ocean applications. Resolution is about 10-60 m.

#### European SAR Constellation : Sentinel-2





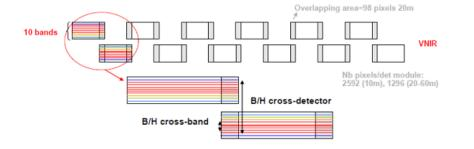


Constellation of 2 satellites carrying optical instruments (multi-spectral imaging)

- Sentinel-2A 06/2015 ...
- Sentinel-2B 03/2017 ...
- Sentinel-2C (TBC)
- Sentinel-2D (TBC)

Mediterranean Sea is covered with Sentinel-2 acquisition producing images with a field of view of 290 km;


There is no Copernicus/ESA Level-2 products for ocean applications. Resolution is about 10-60 m.



Direct analysis of the Brightness temperature modulation

Different observations of the same area are also possible by combining different bands obtained from one detector (~1sec) or by combining bands from two different detector in the overlapping area

Ocean surface waves in cloud-free areas (Sentinel-2)



#### Objectives


Sentinel-1

- Provide a joint estimate of sea state parameters and ocean surface wind field at high resolution (~1-5 km)
- Rain detection (~1 km)
- Characterize storms
  - From wind field
    - Storm centre location and storm eye geometry
    - Storm size
    - Identify frontal structure
  - From texture analysis
    - Map atmospheric conditions
  - From waves
    - Characterize distribution of waves energy, direction and wavelength with respect to storm properties (translation speed and wind structure)
- Investigate the potential of using other SAR missions


#### Sentinel-2

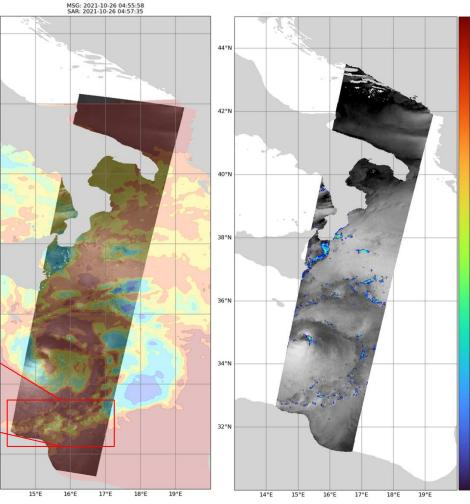
 Provide characterization of ocean waves direction and wavelength within and outside of the storm

Based on systematic co-locations between Sentinel-1 observations and rain rate measurements from ground-based radar, a statistical relationship between rain rate and radar backscattered signal (VV and VH) has been established.



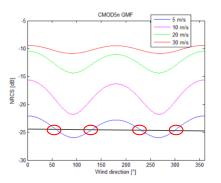
Based on systematic co-locations between Sentinel-1 observations and rain rate measurements from ground-based radar, a statistical relationship between rain rate and radar backscattered signal (VV and VH) has been established.

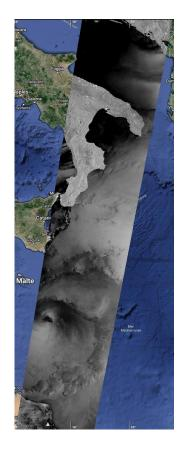




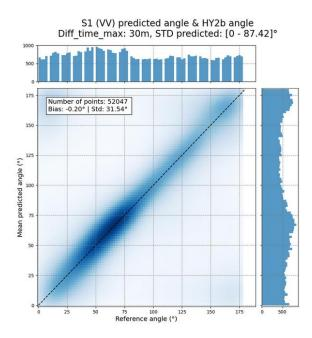
The wind inversion problem is under constrained if we rely only on the backscattered intensity (only one measurements)

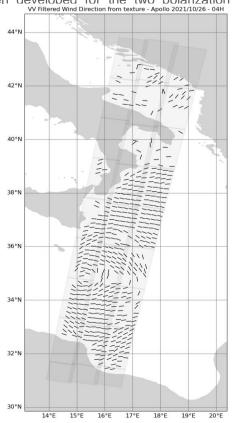
High resolution and phase information from SAR are used to add constraints.

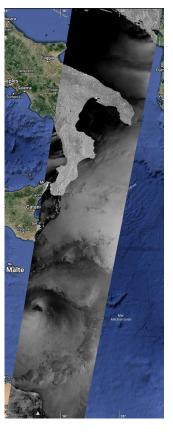


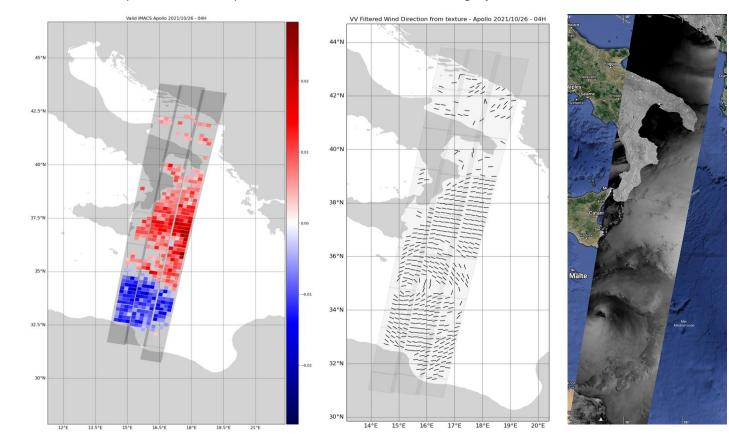


Based on systematic co-locations of Sentinel-1 SAR measurements with WindSat radiometer wind products, a statistical relationship between the roughness texture and the wind direction has been developed for the two polarization developed for the two polarization w Filtered Wind Direction from texture - Apollo 2021/10/26 - 04H

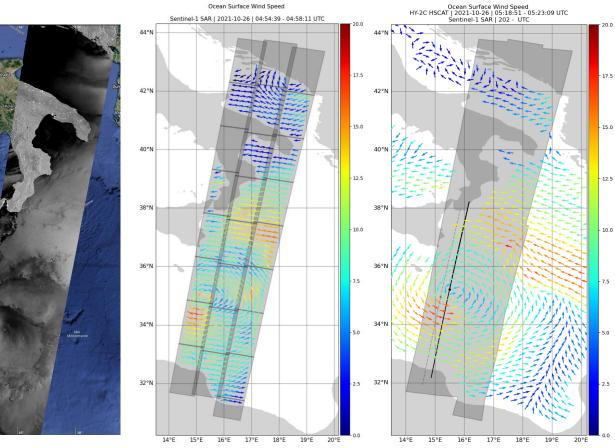






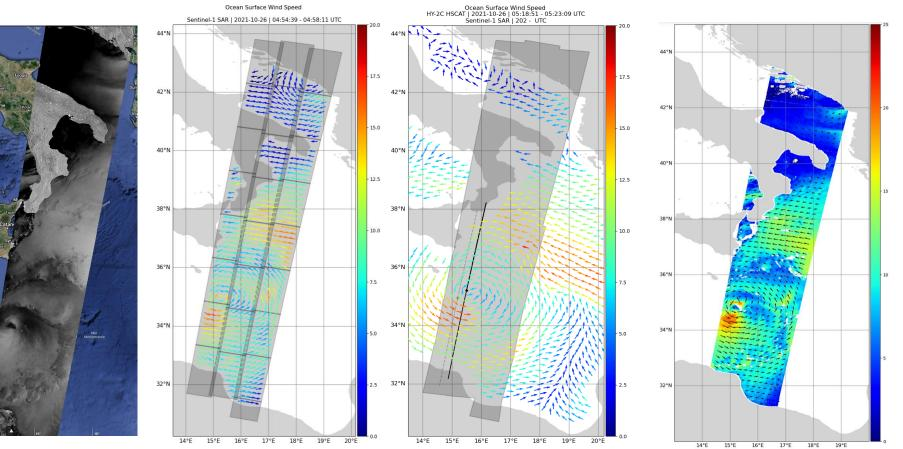


The signature of the decametric wind waves displacements in the phase is used to remove the 180° ambiguity



2021/10/26 morning

Malte

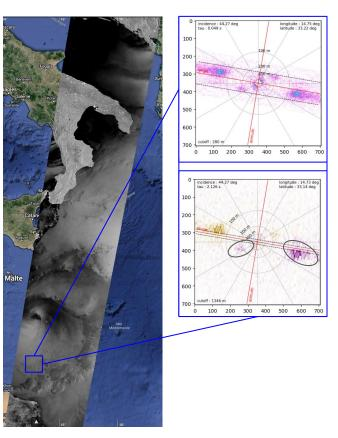


2021/10/26 morning

Malte

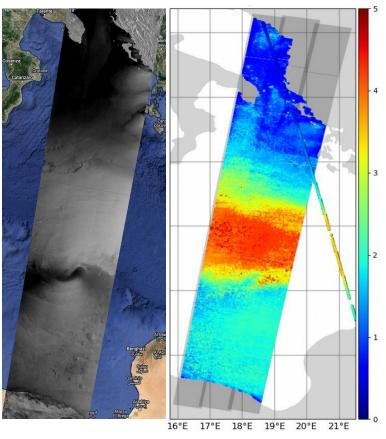
These spectra provide information of the wave energy distribution as observed by the two instruments through a transfer function

The use of images of the same scene but acquired at different times allows for cross-spectra computation to trace the dynamics of the detected waves



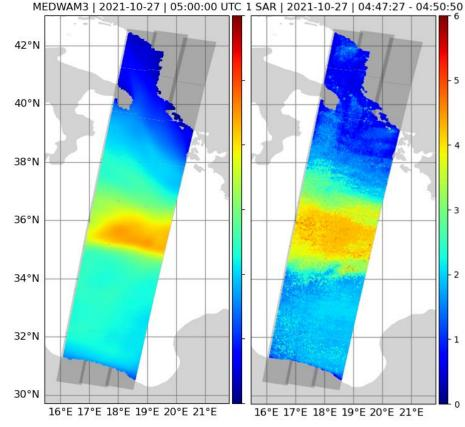
These spectra provide information of the wave energy distribution as observed by the two instruments through a transfer function

The use of images of the same scene but acquired at different times allows for cross-spectra computation to trace the dynamics of the detected waves



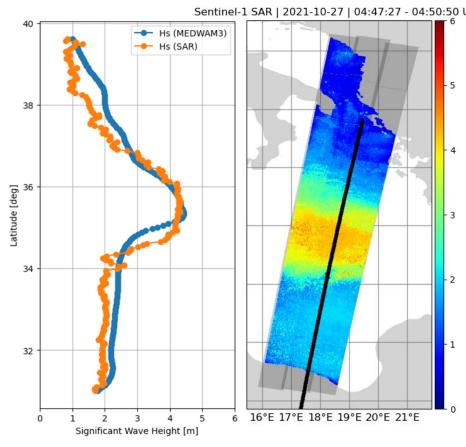
These spectra provide information of the wave energy distribution as observed by the two instruments through a transfer function

The use of images of the same scene but acquired at different times allows for cross-spectra computation to trace the dynamics of the detected waves



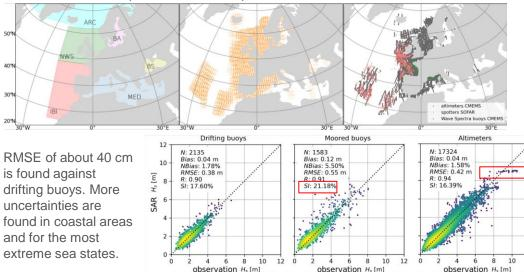
These spectra provide information of the wave energy distribution as observed by the two instruments through a transfer function

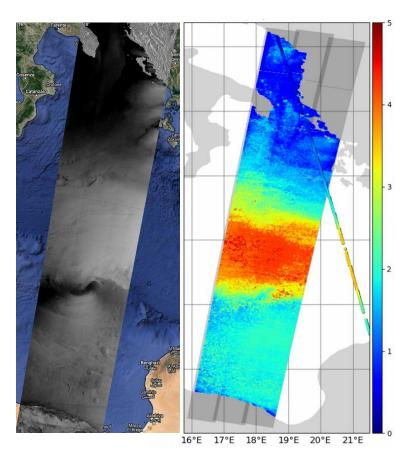
The use of images of the same scene but acquired at different times allows for cross-spectra computation to trace the dynamics of the detected waves



These spectra provide information of the wave energy distribution as observed by the two instruments through a transfer function

The use of images of the same scene but acquired at different times allows for cross-spectra computation to trace the dynamics of the detected waves






The radar backscattered signal and the Brightness Temperature measured at very high resolution can be used to computation image modulation spectra

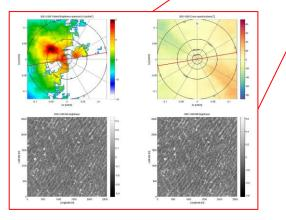
These spectra provide information of the wave energy distribution as observed by the two instruments through a transfer function

The use of images of the same scene but acquired at different times allows for crossspectra computation to trace the dynamics of the detected waves

For Sentinel-2,

- work is going-on to develop the transfer function between the Brightness temperature spectrum and the wave spectrum.
- The wind-waves description is expected to be more accurate than for Sentinel-1 SAR





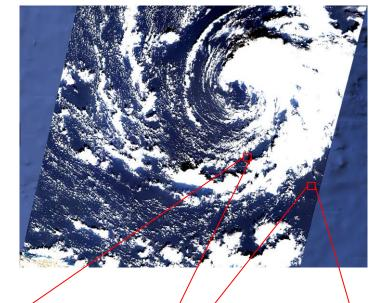
The radar backscattered signal and the Brightness Temperature measured at very high resolution can be used to computation image modulation spectra

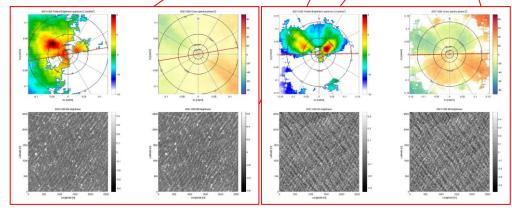
These spectra provide information of the wave energy distribution as observed by the two instruments through a transfer function

The use of images of the same scene but acquired at different times allows for crossspectra computation to trace the dynamics of the detected waves

For Sentinel-2,

- work is going-on to develop the transfer function between the Brightness temperature spectrum and the wave spectrum.
- The wind-waves description is expected to be more accurate than for Sentinel-1 SAR





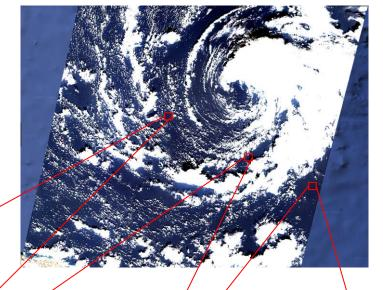
The radar backscattered signal and the Brightness Temperature measured at very high resolution can be used to computation image modulation spectra

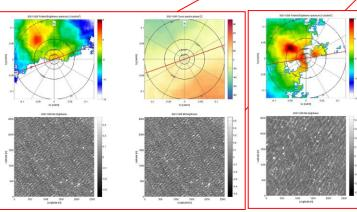
These spectra provide information of the wave energy distribution as observed by the two instruments through a transfer function


The use of images of the same scene but acquired at different times allows for crossspectra computation to trace the dynamics of the detected waves


For Sentinel-2,


- work is going-on to develop the transfer function between the Brightness temperature spectrum and the wave spectrum.
- The wind-waves description is expected to be more accurate than for Sentinel-1 SAR





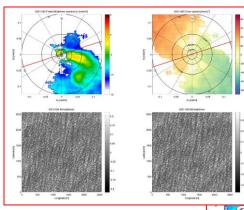




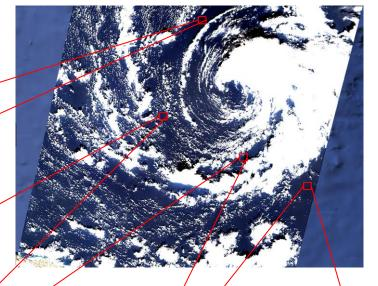


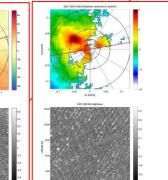
The radar backscattered signal and the Brightness Temperature measured at very high resolution can be used to computation image modulation spectra


These spectra provide information of the wave energy distribution as observed by the two instruments through a transfer function





- ene but acquired at different times allows for crossamics of the detected waves
- op the transfer function between the Brightness e wave spectrum.
- is expected to be more accurate than for Sentinel-1










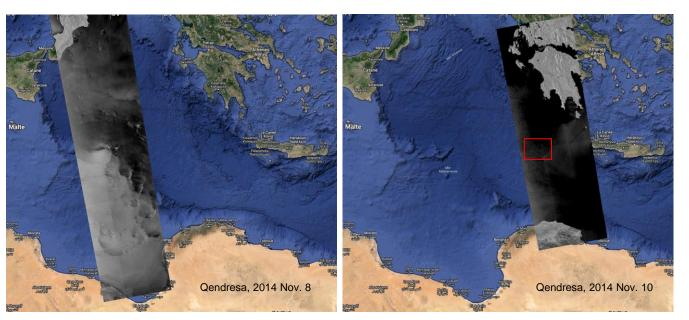


- A first version/set of algorithm/products can provide jointly information on
  - Rain rate (100m) : rain may be subject to further improvements in the case of extreme winds
  - Ocean surface wind field (1 km) : Wind direction and associated error needs to be included in the products
  - Ocean surface waves parameters (5 km) : including Hs, wind sea Hs and mean period. The validity range of the product will be extended and errors improved. Dedicated work is needed for full 2D wave spectrum retrieval
  - Analysis of the sea surface roughness can help to trace the stability in the MABL.

- A first version/set of algorithm/products can provide jointly information on
  - Rain rate (100m) : rain may be subject to further improvements in the case of extreme winds
  - Ocean surface wind field (1 km) : Wind direction and associated error needs to be included in the products
  - Ocean surface waves parameters (5 km) : including Hs, wind sea Hs and mean period. The validity range of the product will be extended and errors improved. Dedicated work is needed for full 2D wave spectrum retrieval
  - Analysis of the sea surface roughness can help to trace the stability in the MABL.

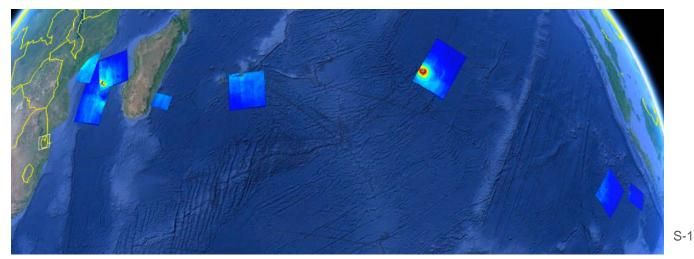


- A first version/set of algorithm/products can provide jointly information on
  - Rain rate (100m) : rain may be subject to further improvements in the case of extreme winds
  - Ocean surface wind field (1 km) : Wind direction and associated error needs to be included in the products
  - Ocean surface waves parameters (5 km) : including Hs, wind sea Hs and mean period. The validity range of the product will be extended and errors improved. Dedicated work is needed for full 2D wave spectrum retrieval
  - Analysis of the sea surface roughness can help to trace the stability in the MABL.




Inertial waves after Quendresea medicane passage West of Crete

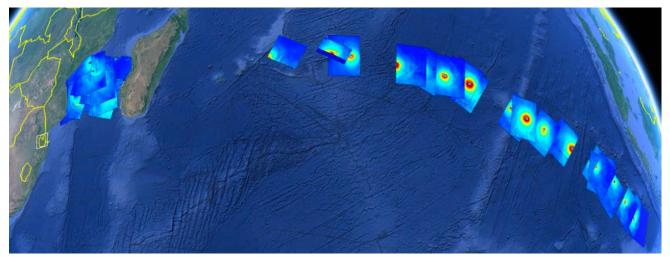
- A first version/set of algorithm/products can provide jointly information on
  - Rain rate (100m) : rain may be subject to further improvements in the case of extreme winds
  - Ocean surface wind field (1 km) : Wind direction and associated error needs to be included in the products
  - Ocean surface waves parameters (5 km) : including Hs, wind sea Hs and mean period. The validity range of the product will be extended and errors improved. Dedicated work is needed for full 2D wave spectrum retrieval
  - Analysis of the sea surface roughness can help to trace the stability in the MABL.
- As analyzed by A. Avenas (see next presentation), in the case of Apollo Sentinel-1 misses the mature phase of the storm. Collaboration between ESA, JAXA and CSA could lead to a better sampling (inspired from the TC activity and in preparation of ROSE-L)



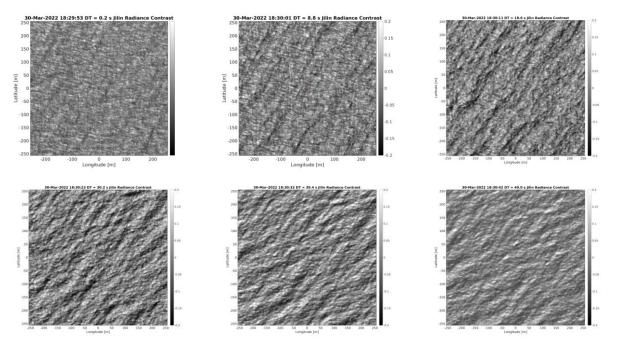
- A first version/set of algorithm/products can provide jointly information on
  - Rain rate (100m) : rain may be subject to further improvements in the case of extreme winds
  - Ocean surface wind field (1 km) : Wind direction and associated error needs to be included in the products
  - Ocean surface waves parameters (5 km) : including Hs, wind sea Hs and mean period. The validity range of the product will be extended and errors improved. Dedicated work is needed for full 2D wave spectrum retrieval
  - Analysis of the sea surface roughness can help to trace the stability in the MABL.
- As analyzed by A. Avenas (see next presentation), in the case of Apollo Sentinel-1 misses the mature phase of the storm. Collaboration between ESA, JAXA and CSA could lead to a better sampling (inspired from the TC activity and in preparation of ROSE-L)



- A first version/set of algorithm/products can provide jointly information on
  - Rain rate (100m) : rain may be subject to further improvements in the case of extreme winds
  - Ocean surface wind field (1 km) : Wind direction and associated error needs to be included in the products
  - Ocean surface waves parameters (5 km) : including Hs, wind sea Hs and mean period. The validity range of the product will be extended and errors improved. Dedicated work is needed for full 2D wave spectrum retrieval
  - Analysis of the sea surface roughness can help to trace the stability in the MABL.
- As analyzed by A. Avenas (see next presentation), in the case of Apollo Sentinel-1 misses the mature phase of the storm. Collaboration between ESA, JAXA and CSA could lead to a better sampling (inspired from the TC activity and in preparation of ROSE-L)



- In cloud-free area, optical images can be used to trace the waves evolution (Wavelength, Direction) including swell and wind waves.
- Active research to define the transfer function and range of validity



Jilin video acquisitions (> 60 s) to check the multiple azimuth sunglint effect on waves detection

