ATMOS 2024 July 1, 2024

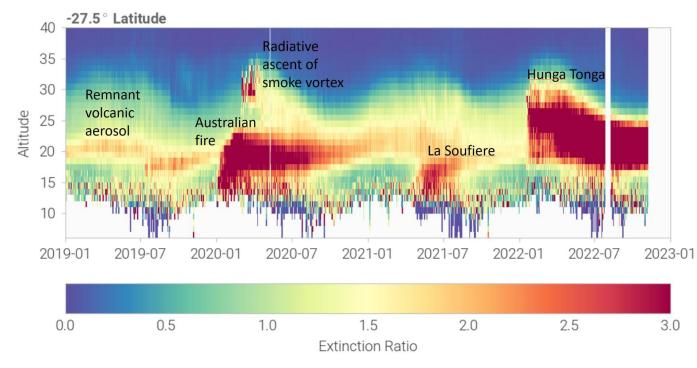
The ALTIUS Stratospheric Aerosol Data Product

Doug Degenstein, Adam Bourassa, Bion Larson, Daniel Zawada



Stratospheric Aerosol

- Sub-micron sized droplets that are primarily sulphuric acid
- Important for chemical, dynamical, and radiative balance
- Background layer perturbed by large-scale events
 - Small and large volcanic eruptions
 - Recently large volcanic and forest fire activity





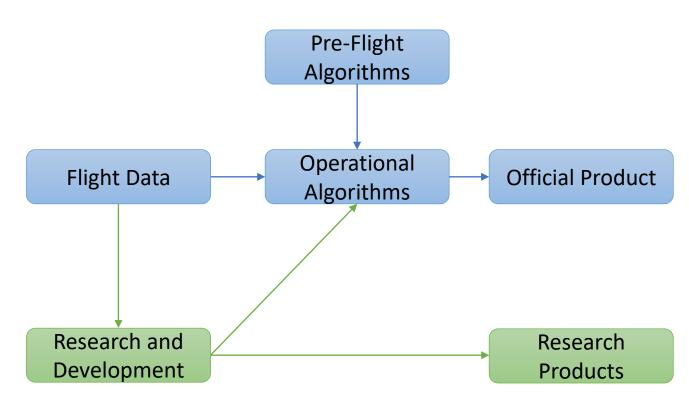
Stratospheric Aerosol with ALTIUS

- Contributes significant scattering to visible/near infrared wavelengths
 - Ozone interference in the Chappuis absorption band
 - Not what I am going to talk about today
- Today: The secondary product retrieval and how ALTIUS can contribute to stratospheric aerosol science
 - A significant role in continuing the stratospheric aerosol record
 - Potential for "self-validation" comparing ALTIUS occultation measurements with limb scatter measurements
 - The imaging nature of ALTIUS can provide more information on the horizontal extent of stratospheric plumes
 - Several recent injections have been highly localized in the stratosphere (Australian wildfires, Hunga Tonga)



Aerosol Secondary Product Philosophy

- Our experience is that there are always unknowns with real flight data
- Having a well tested algorithm that is known to work with other instruments lets us get a useful data product out quickly
 - Aerosol secondary product is based upon decades of experience with OSIRIS + OMPS-LP
- Opportunity for future improvements in a more research sense





General ALTIUS Aerosol Retrieval Approach

- Based on heritage from the OSIRIS and USask OMPS-LP algorithms
- Assume:
 - Particle size distribution + Composition Representative single mode lognormal based on balloon in-situ measurements
- Retrieve:
 - Equivalent Lambertian surface reflectance by matching absolute limb radiances at 675 nm in upper stratosphere
 - Aerosol number density using radiances at **multiple wavelengths**
- Screen:
 - Cloud detection algorithm to set the lowest retrieved altitude
- Report:
 - Extinction coefficient at a reference wavelength (much less sensitive to assumption on size/composition)



Differences from Aerosol used for Ozone Correction

Aerosol Used in Ozone Correction

Secondary Product Aerosol

Single wavelength



Multiple wavelengths optimized to reduce sensitivity to particle size

Low vertical resolution, tied to ozone retrieval

Horizontal resolution tied to ozone retrieval

Vertical resolution optimized for ALTIUS SNR/sampling

Opportunities to perform higher horizontal resolution retrievals (depending on binning, etc) for extreme events



Multiple Wavelength Retrieval

- The original OSIRIS retrieval used 750 nm radiances normalized by 470 nm radiances
 - It was thought the normalization reduces sensitivity to Rayleigh scattering and particle size
- A study by Rieger et. al. (2018) showed that normalizing by 470 nm helps in backscatter, but is harmful in forward scatter
 - Different "regimes" of aerosol effects, in forward scatter the single scatter phase function is dominant, in backward scatter the "integrated" phase function is more important (multiple scatter)
- For OSIRIS V7 we developed a way to dynamically adjust this normalization on a scan by scan basis



Multiple Wavelength Retrieval

• At each altitude we calculate

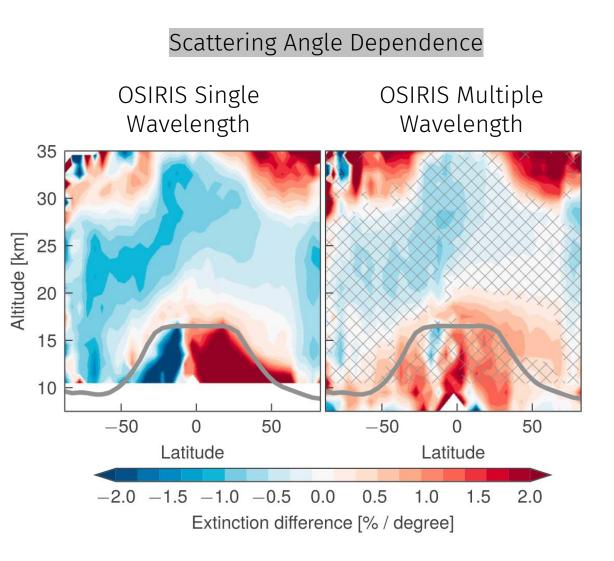
 $y = w_1 \log(I(470nm)) + w_2 \log(I(675nm)) + w_3 \log(I(750nm)) + w_4 \log(I(805nm)))$

- The original OSIRIS retrieval was w = [-1, 0, 1, 0]
- The ALTIUS aerosol retrieval in the ozone retrieval is w = [0, 0, 1, 0]
- For the secondary product we maximize the information content of the retrieval by adjusting the weights for each measurements
 - Reduces sensitivity to measurement geometry
 - Tends to cancel some errors due to particle size
- The exact wavelengths used are flexible, and will be tailored to ALTIUS instrument performance
 - Baseline before the flight, easy to adjust during commissioning if necessary



Example Improvement

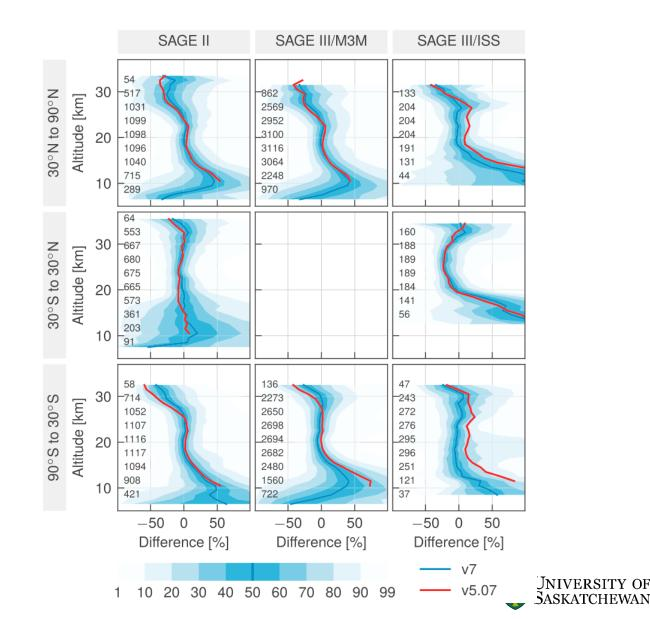
- Extinction should be relatively insensitive to scattering geometry
- For OSIRIS we measure the same air mass each day with different scattering angles
 - Multiple wavelength retrieval reduces biases between these two measurements
- We hope to validate ALTIUS similarly using limb/occultation matching





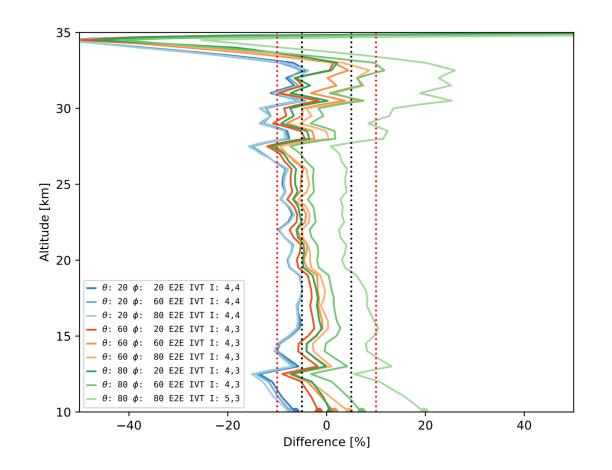
Expected Performance/Improvement

- For OSIRIS we see overall improvement in the multiple wavelength retrieval
 - Largest improvement with respect to SAGE III where the scattering geometry may not be uniformly distributed
- Impact on ALTIUS is expected to be larger because of the more extreme scattering geometries viewed



Algorithm Status

- Initial version of the algorithm has been implemented into the ALTIUS processing chain
- Full End-to-End simulations are being done with realistic instrument models to assess expected errors
- Currently expect instrumental errors on the order of ~5-10% primarily from straylight
 - Considering algorithm updates to improve the performance

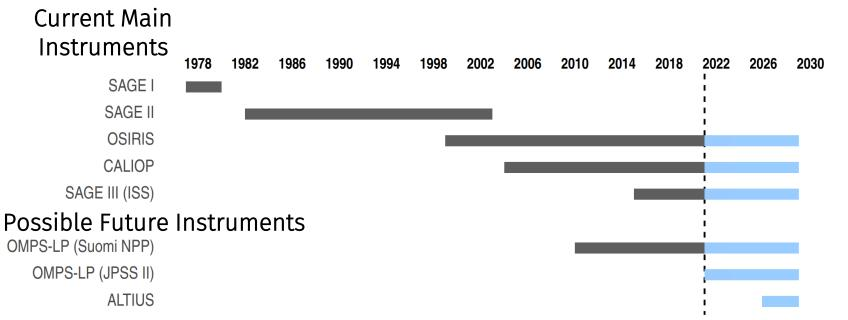




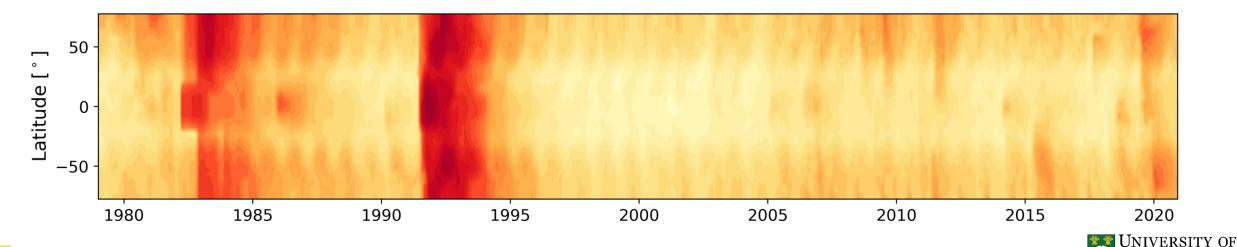
ALTIUS Aerosol Science Contributions

Contribution to Global Aerosol Record

- GloSSAC is a multiinstrument continuous stratospheric aerosol datarecord that is used for many applications including the CMIP6 model runs
- Many of the included instruments are beyond their designed lifetime

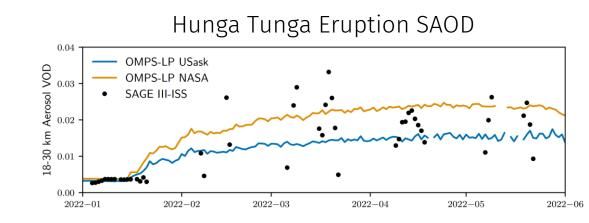


SASKATCHEWAN



ALTIUS Contribution to Uncertainty Understanding

- This will be the first time period we have two super dense sampling aerosol instruments (ALTIUS + OMPS-LP)
 - + ALTIUS occultation
- There are still very large uncertainties on estimating AOD injections from large events
 - Different retrievals from the same instrument can have factors of 2 differences
- Potential to learn a lot about what is possible with limb scatter aerosol

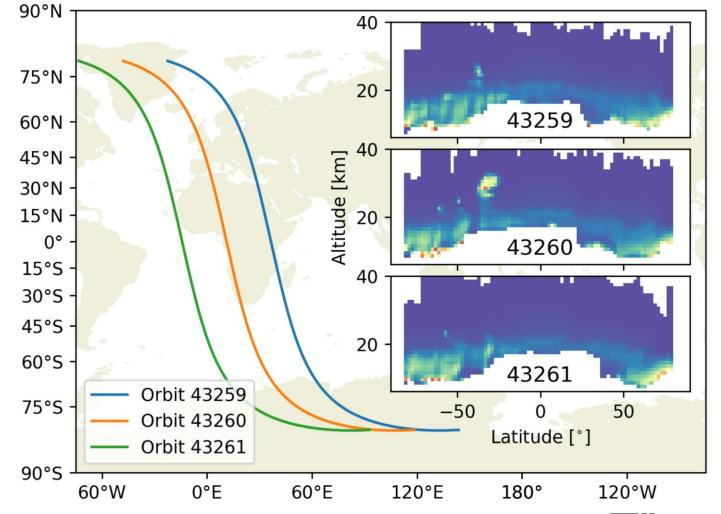




ALTIUS Imaging Benefits

- Recent events have caused highly localized horizontal structures
- Three consecutive orbits of measurements from OMPS-LP
- Horizontal (cross-track) imaging of ALTIUS will provide a new and novel view of localized plumes

2020 Australian Forest Fires Event



NIVERSITY OF ASKATCHEWAN

Conclusions

- Stratospheric aerosol both has large impacts on the atmosphere and interferes with the ozone retrieval
- A multi-wavelength retrieval algorithm is proposed for an aerosol secondary product based on state of the art OSIRIS algorithms
 - Will also be used as auxiliary input to improve the ozone retrieval
- ALTIUS can play a significant role in extending and maintaining the global stratospheric aerosol time series
 - Comparisons with OMPS-LP will offer a wealth of information on what is possible with limb scatter aerosol retrievals
- The imaging nature of ALTIUS will be helpful in understanding the horizontal and vertical extent of localized plumes



Conclusions

- Stratospheric aerosol both has large impacts on the atmosphere and interferes with the ozone retrieval
- A multi-wavelength retrieval algorithm is proposed for an aerosol secondary product based on state of the art OSIRIS algorithms
 - Will also be used as auxiliary input to improve the ozone retrieval
- ALTIUS can play a significant role in extending and maintaining the global stratospheric aerosol time series
 - Comparisons with OMPS-LP will offer a wealth of information on what is possible with limb scatter aerosol retrievals
- The imaging nature of ALTIUS will be helpful in understanding the horizontal and vertical extent of localized plumes

Thank you!



Back-up slides



ALTIUS - MAG - Nov 21 2022

Cloud Detection

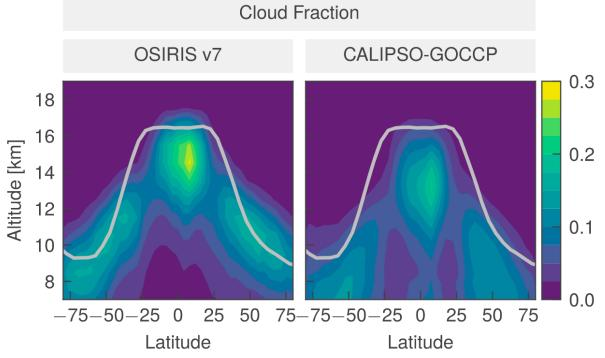
- Near tropopause, the aerosol signature is contaminated by clouds
 - Primarily cirrus (ubiquitous sub-visual in tropics)
- Cloud particles are large, and have a sharp vertical number density gradient

$$R = \frac{\partial \log I (745 nm)}{\partial z} - \frac{\partial \log I (1020 nm)}{\partial z}$$

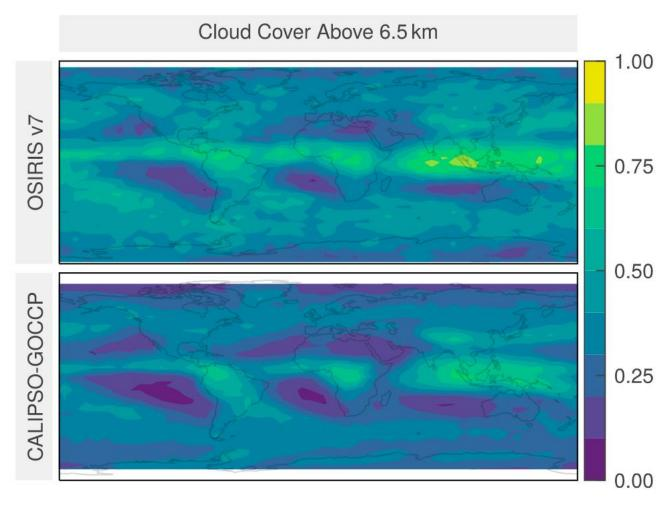
- A threshold can be applied to R to detect clouds
 - False positives for large volcanic plumes
- Instead, we apply a threshold to *R* · (*Retrieved Aerosol Extinction*)



Cloud Detection Applied to OSIRIS



- Generally, detects clouds at a slightly larger frequency and higher altitude than CALIPSO-GOCCP
- Could be from higher sensitivity of limb scatter technique
- Mask aerosol extinction below the cloud top





Lower Bound Improvements

- Typically we only consider aerosol information useful above the cloud top
- The normal way to handle this is to retrieve to a low altitude (~6-10 km) and then screen the data for clouds afterwards
- Retrieving into a thick cloud can cause problems at higher altitudes
 - Influences the radiative upwelling
 - Retrieval sometimes adds oscillations at upper altitudes to better match the low altitude cloud viewing lines of sight

