



Long-term satellite, balloon sonde and ground-based observations of SO₂ emissions from Volcán Turrialba, Costa Rica

Henry Selkirk, NASA ESD

Holger Vömel, NCAR EOL J. Andrés Diaz, U. de Costa Rica & Inficon

Gary Morris, NOAA GML Geoffroy Avard, OVSICORI

Jimmy Flynn, U. of Houston Paul Walter, St. Edwards Univ.

Ernesto Corrales & Alfredo Alan, Univ. de Costa Rica

Can Li , NASA GSFC & Univ. of Maryland College Park

Ryan Stauffer & Nick Krotkov, NASA G

Nicolas Theys, BIRA-IASB Pascal Hedelt, I

Valverde, (formerly) Univ.

















Background and Motivation









- Since the very first Ticosonde CFH and ECC launches in 2005, **notches in the ozone profiles** have been observed frequently
- The growing activity of Turrialba Volcano less than 50 km upwind suggested that these notches were caused by **SO₂ interfering with the O₃ measurement chemistry** within the ECC cathode
- This was confirmed with the first dual-ozonesonde launch at San José in February 2012
- Ticosonde SO₂ measurements of plume height are useful for in situ validation
- However, there remain significant challenges for validation of satellite column estimates due to sampling considerations, both temporal and spatial, as well as the limitations of the ozonesondeinterference measurement
- The higher resolution of TROPOMI SO₂ measurement should be a substantial improvement over the lower-resolution OMI measurements
- On the instrumentation side, the new SO2 sonde isaddressing the limitations of the inferred and dual ozonesonde approaches

Outline









- Ground-based & sonde measurements of SO₂ from Volcán Turrialba, Costa Rica
 - OVSICORI's dual-DOAS flux measurement system on the Turrialba summit dome
 - SO₂ notches/layers in ozonesonde profiles downstream of the volcano
 - Altitude of the SO₂ notches/layers
- Examples of single-pixel match-ups of sonde SO₂ to (i) OMI PCA retrieval and (ii) Sentinel 5P VCD
- Show OMI PCA total column SO₂ station times series San José, 2004 to present
- Compare mean TRL and max TRL and statistics of relationship to sonde SO₂
- Contrast improved S5P VCD relationship to sonde SO₂ since 2018
- Compare dual sonde vs. SO₂ sonde techniques and advantages of latter
- Summary and conclusions

Data kindly provided by (i) Can Li, NASA GSFC/UMD and (ii) Nicolas Theys, BIRA-IASB

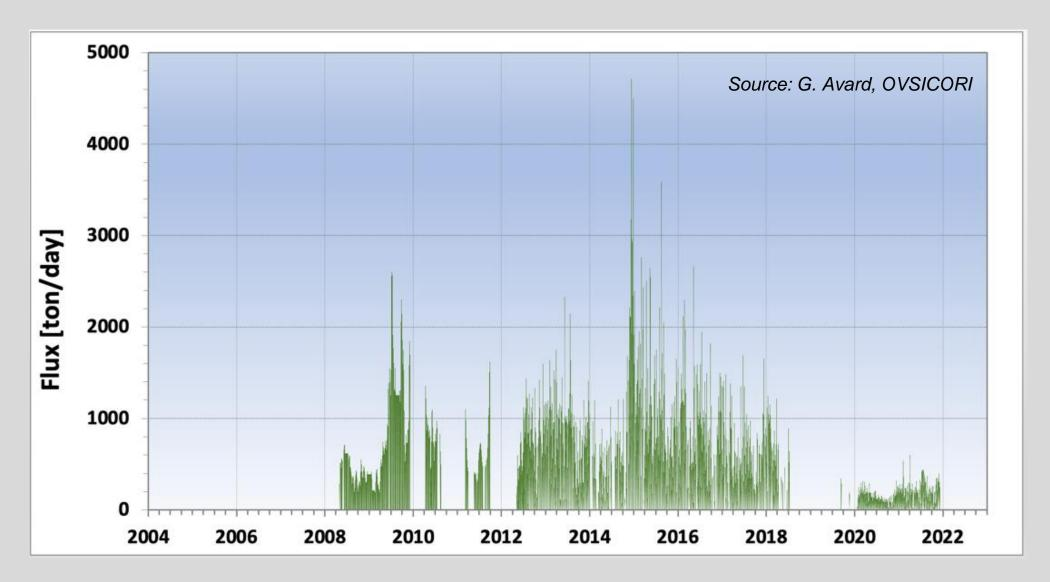
DOAS SO₂ flux: West slope of Turrialba











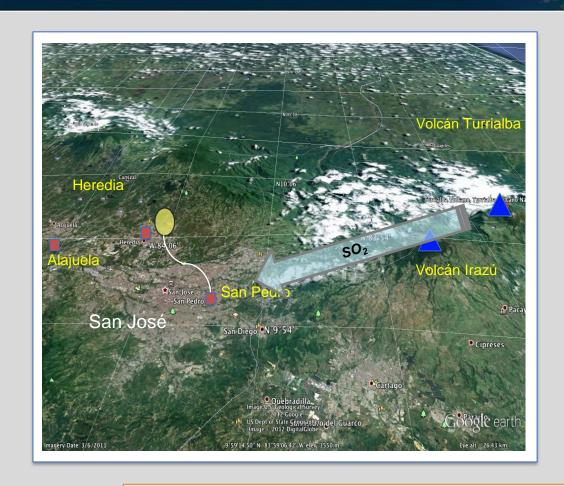
SO₂ notches in ozonesonde profiles

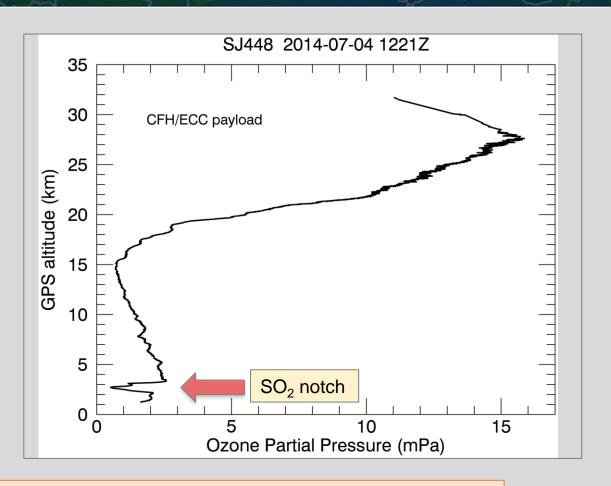












Since 2005, layers of SO₂ have appeared as interference notches in ozone profiles launched from the successive Ticosonde sites at Alajuela, Heredia and San Pedro. All are located downstream of Turrialba and the notches are due to SO₂ emitted from the volcano.

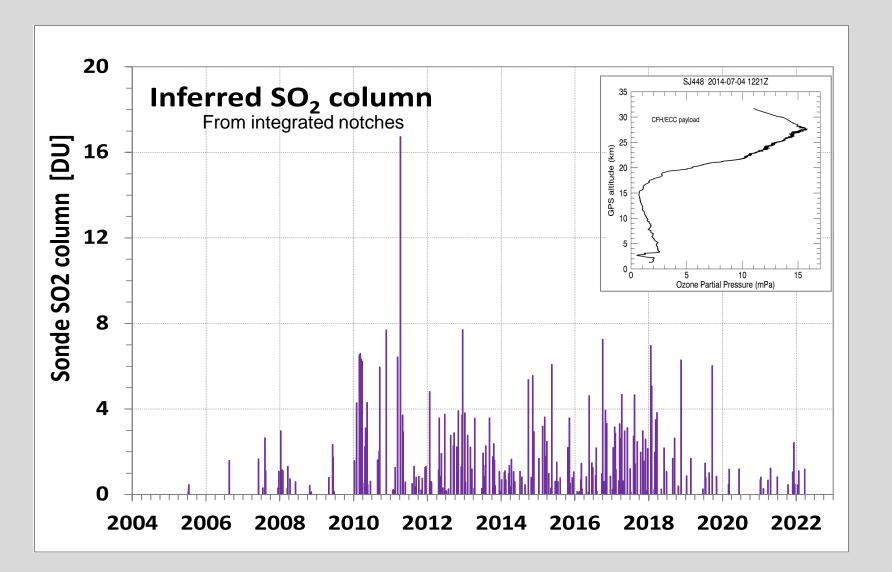
Ozonesonde 'notch' SO₂ @ San José

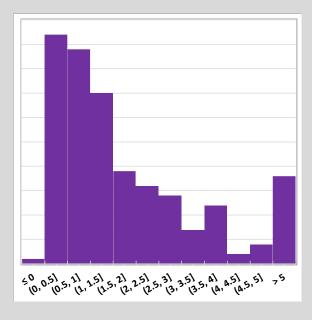












Average = 1.89 DU Std Dev = 2.00 DU n = 217

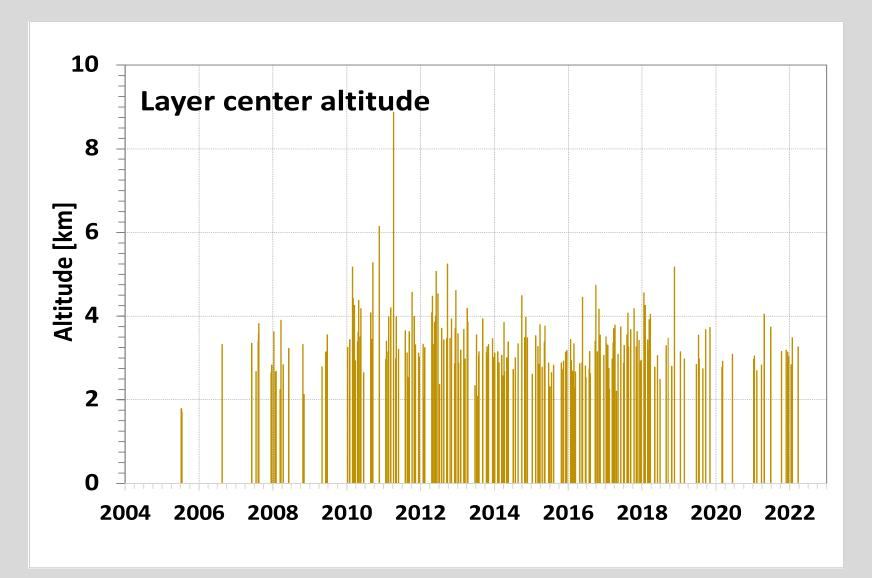
SO₂ notch altitude

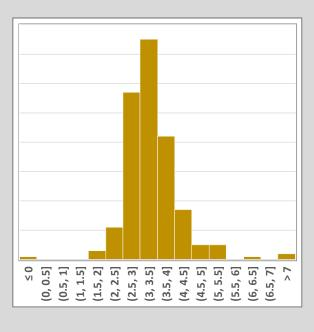












Average = 3.35 km Std Dev = 0.76 km n = 217

Sonde SO₂ and OMI PCA TRL

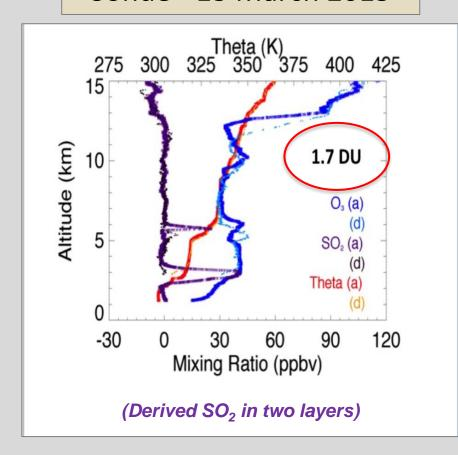






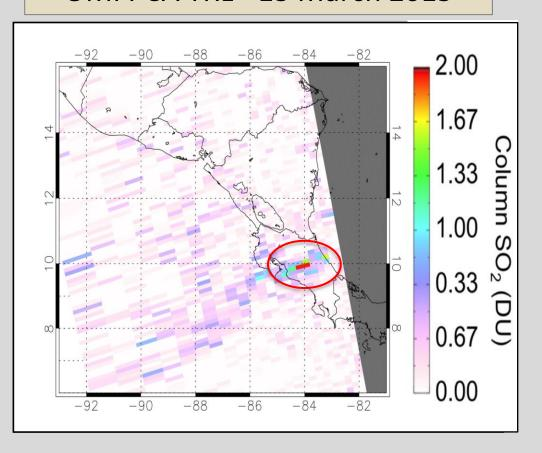


Sonde - 13 March 2015



Tropospheric column derived from the dual sonde technique* is 1.7 DU SO₂. Sonde column in excellent agreement with single, co-located OMI PCA pixel.

OMI PCA TRL - 13 March 2015



*The dual-sonde technique is based on the same principle as the inferred approach.

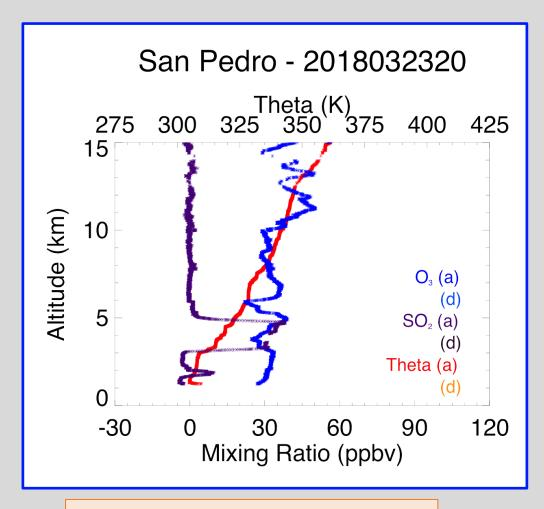
Dual sonde SO₂ and TROPOMI VCD

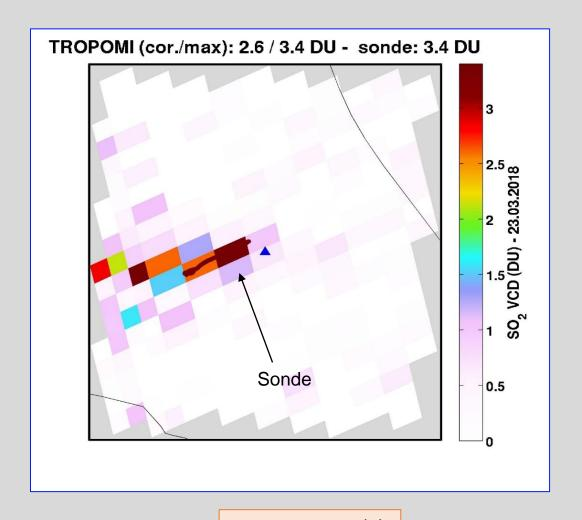












Dual Sonde ⇒ 3.4 DU (w/ averaging kernel)

3.4 DU over sonde!

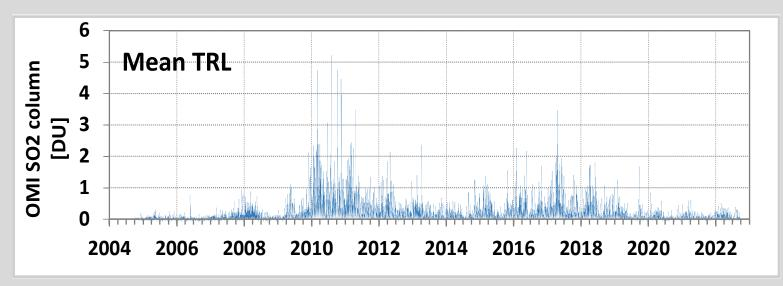
OMI PCA TRL (3-km) retrievals at San José

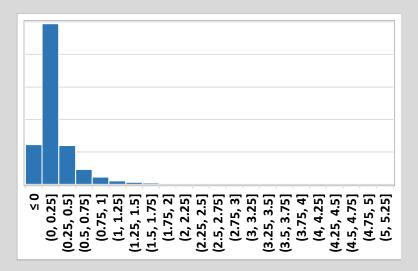


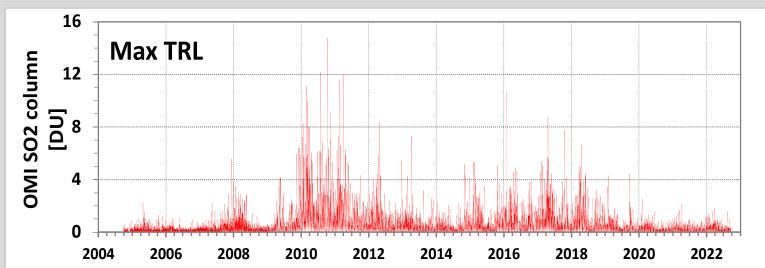


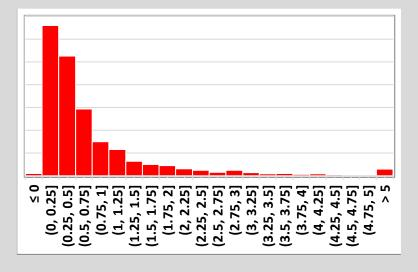












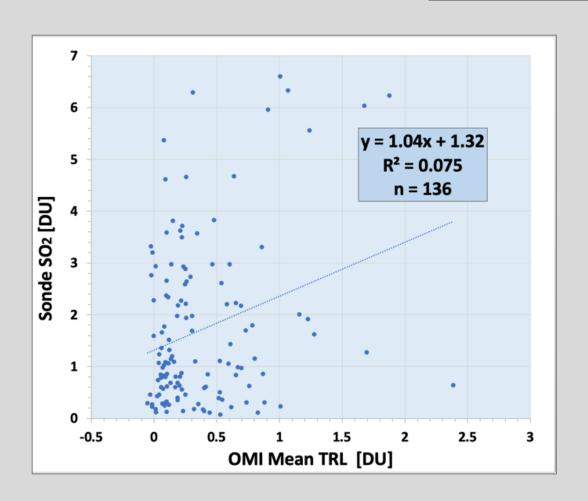


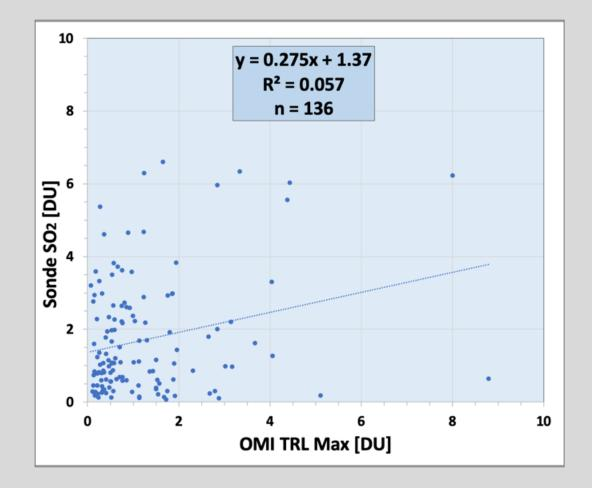






7/8/05 - 3/24/22





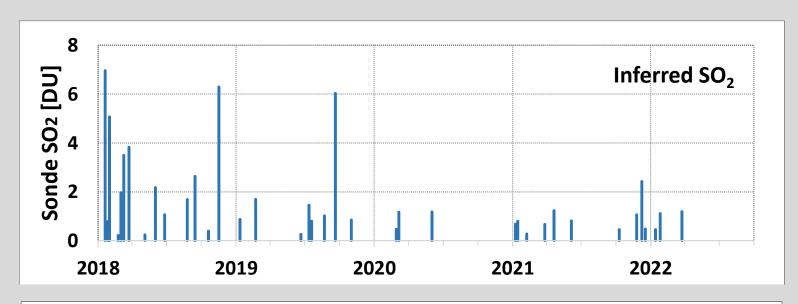
Sonde SO₂ and Max OMI TRL

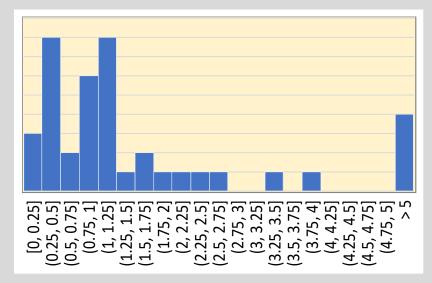


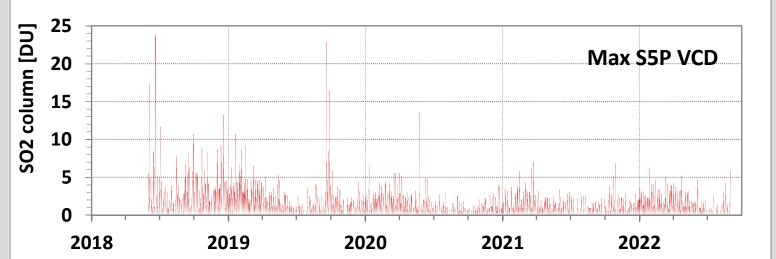


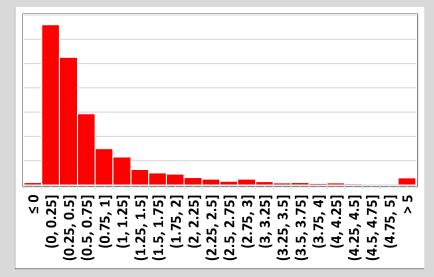












Sonde SO₂ vs Mean and Max SP5 VCD

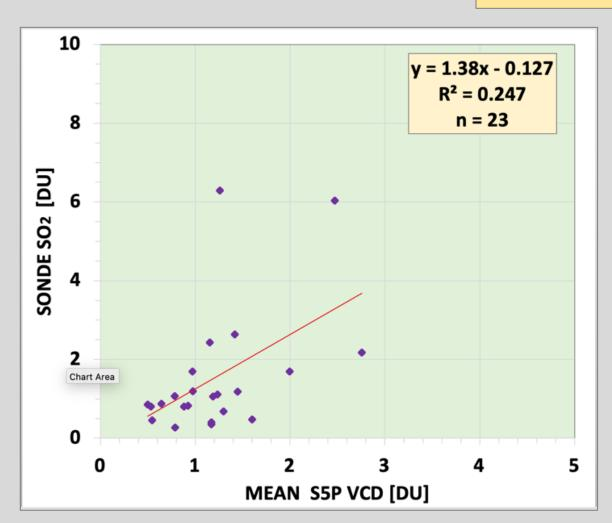


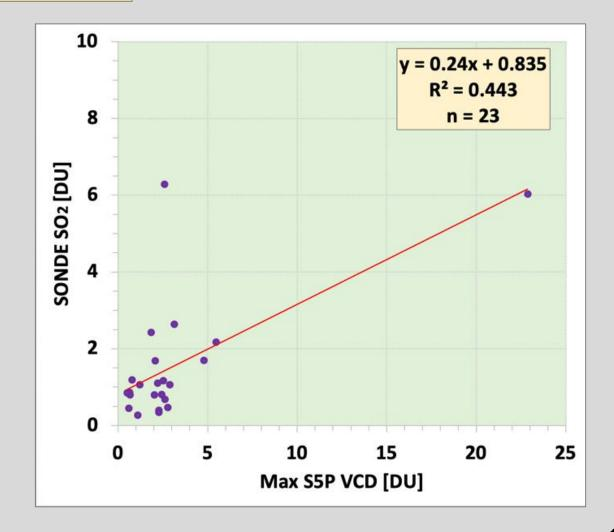






6/1/18 - 3/24/22





The novel SO₂ sonde



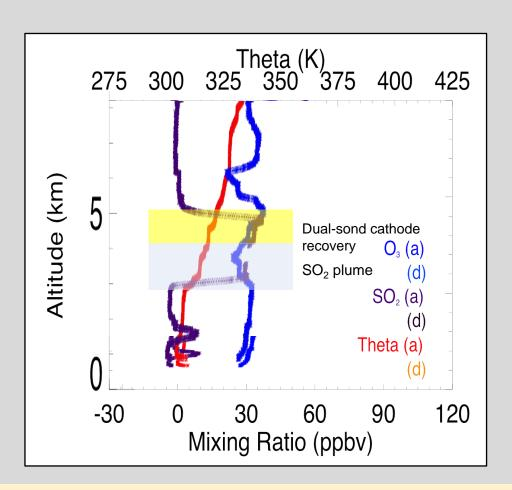




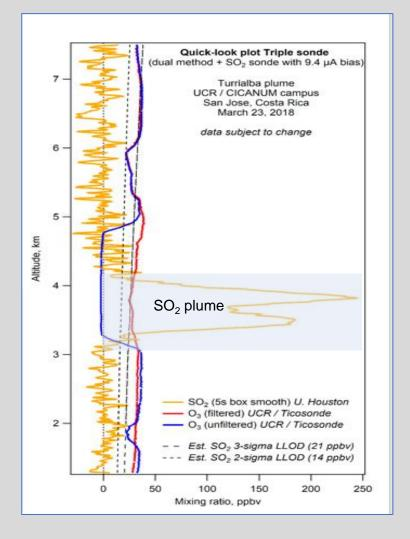


23 March 2018

Dual Sonde (same payload)







*Yoon et al., Development and testing of a novel sulfur dioxide sonde, https://doi.org/10.5194/amt-15-4373-2022









- Extracted overflight timeseries (50-km radius) for the mean and max SO₂ column centered at Ticosonde sounding sites in the San José, Costa Rica from both OMI PCA TRL and TROPOMI VCD
- Ground-based and balloonsonde as well as OMI and TROPOMI measurements have shown ongoing SO₂ emissions from Turrialba Volcano since at least 2005 to the present
- The Ticosonde balloonsonde measurements downstream of Turrialba provide strong and consistent evidence for SO₂ layers centered close to the 3500-m altitude of Turrialba
- While individual pixels can show close agreement in the column SO₂ between integrated notched profiles, there is no correlation between the OMI station timeseries and the sonde columns
- The higher resolution of the Sentinel 5P overflight timeseries does show correlation, particularly for the maximum pixel within each 50-km sample
- There remain other sample challenges, particularly the ~6-hour time gap between launch and S5P overflight
- Finally, the new SO2 sonde avoids the SO₂ saturation effects that limit the accuracy of the current sounding profiles with single- and dual-ozonesonde approaches









- Extracted overflight timeseries (50-km radius) for the mean and max SO₂ column centered at Ticosonde sounding sites in the San José, Costa Rica from both OMI PCA TRL and TROPOMI VCD
- Ground-based and balloonsonde as well as OMI and TROPOMI measurements have shown ongoing SO₂ emissions from Turrialba Volcano since at least 2005 to the present
- The Ticosonde balloonsonde measurements downstream of Turrialba provide strong and consistent evidence for SO₂ layers centered close to the 3500-m altitude of Turrialba
- While individual pixels can show close agreement in the column SO₂ between integrated notched profiles, there is no correlation between the OMI station timeseries and the sonde columns
- The higher resolution of the Sentinel 5P overflight timeseries does show correlation, particularly for the maximum pixel within each 50-km sample
- There remain other sample challenges, particularly the ~6-hour time gap between launch and S5P overflight
- Finally, the new SO2 sonde avoids the SO₂ saturation effects that limit the accuracy of the current sounding profiles with single- and dual-ozonesonde approaches









- Extracted overflight timeseries (50-km radius) for the mean and max SO₂ column centered at Ticosonde sounding sites in the San José, Costa Rica from both OMI PCA TRL and TROPOMI VCD
- Ground-based and balloonsonde as well as OMI and TROPOMI measurements have shown ongoing
 SO₂ emissions from Turrialba Volcano since at least 2005 to the present
- The Ticosonde balloonsonde measurements downstream of Turrialba provide strong and consistent evidence for SO₂ layers centered close to the 3500-m altitude of Turrialba
- While individual pixels can show close agreement in the column SO₂ between integrated notched profiles, there is no correlation between the OMI station timeseries and the sonde columns
- The higher resolution of the Sentinel 5P overflight timeseries does show correlation, particularly for the maximum pixel within each 50-km sample
- There remain other sample challenges, particularly the ~6-hour time gap between launch and S5P overflight
- Finally, the new SO2 sonde avoids the SO₂ saturation effects that limit the accuracy of the current sounding profiles with single- and dual-ozonesonde approaches









- Extracted overflight timeseries (50-km radius) for the mean and max SO₂ column centered at Ticosonde sounding sites in the San José, Costa Rica from both OMI PCA TRL and TROPOMI VCD
- Ground-based and balloonsonde as well as OMI and TROPOMI measurements have shown ongoing SO₂ emissions from Turrialba Volcano since at least 2005 to the present
- The Ticosonde balloonsonde measurements downstream of Turrialba provide strong and consistent evidence for SO₂ layers centered close to the 3500-m altitude of Turrialba
- While individual pixels can show close agreement in the column SO₂ between integrated notched profiles, there is no correlation between the OMI station timeseries and the sonde columns
- The higher resolution of the Sentinel 5P overflight timeseries does show correlation, particularly for the maximum pixel within each 50-km sample
- There remain other sample challenges, particularly the ~6-hour time gap between launch and S5P overflight
- Finally, the new SO2 sonde avoids the SO₂ saturation effects that limit the accuracy of the current sounding profiles with single- and dual-ozonesonde approaches









- Extracted overflight timeseries (50-km radius) for the mean and max SO₂ column centered at Ticosonde sounding sites in the San José, Costa Rica from both OMI PCA TRL and TROPOMI VCD
- Ground-based and balloonsonde as well as OMI and TROPOMI measurements have shown ongoing SO₂ emissions from Turrialba Volcano since at least 2005 to the present
- The Ticosonde balloonsonde measurements downstream of Turrialba provide strong and consistent evidence for SO₂ layers centered close to the 3500-m altitude of Turrialba
- While individual pixels can show close agreement in the column SO₂ between integrated notched profiles, there is no correlation between the OMI station timeseries and the sonde columns
- The higher resolution of the Sentinel 5P overflight timeseries does show correlation, particularly for the maximum pixel within each 50-km radius sample
- There remain other sample challenges, particularly the ~6-hour time gap between launch and S5P overflight
- Finally, the new SO2 sonde avoids the SO₂ saturation effects that limit the accuracy of the current sounding profiles with single- and dual-ozonesonde approaches









- Extracted overflight timeseries (50-km radius) for the mean and max SO₂ column centered at Ticosonde sounding sites in the San José, Costa Rica from both OMI PCA TRL and TROPOMI VCD
- Ground-based and balloonsonde as well as OMI and TROPOMI measurements have shown ongoing
 SO₂ emissions from Turrialba Volcano since at least 2005 to the present
- The Ticosonde balloonsonde measurements downstream of Turrialba provide strong and consistent evidence for SO₂ layers centered close to the 3500-m altitude of Turrialba
- While individual pixels can show close agreement in the column SO₂ between integrated notched profiles, there is no correlation between the OMI station timeseries and the sonde columns
- The higher resolution of the Sentinel 5P overflight timeseries does show correlation, particularly for the maximum pixel within each 50-km sample
- There remain other sample challenges, particularly the ~6-hour time gap between launch and S5P overflight
- Finally, the new SO2 sonde avoids the SO₂ saturation effects that limit the accuracy of the current sounding profiles with single- and dual-ozonesonde approaches









- Extracted overflight timeseries (50-km radius) for the mean and max SO₂ column centered at Ticosonde sounding sites in the San José, Costa Rica from both OMI PCA TRL and TROPOMI VCD
- Ground-based and balloonsonde as well as OMI and TROPOMI measurements have shown ongoing SO₂ emissions from Turrialba Volcano since at least 2005 to the present
- The Ticosonde balloonsonde measurements downstream of Turrialba provide strong and consistent evidence for SO₂ layers centered close to the 3500-m altitude of Turrialba
- While individual pixels can show close agreement in the column SO₂ between integrated notched profiles, there is no correlation between the OMI station timeseries and the sonde columns
- The higher resolution of the Sentinel 5P overflight timeseries does show correlation, particularly for the maximum pixel within each 50-km sample
- There remain other sample challenges, particularly the ~6-hour time gap between launch and S5P overflight
- Finally, the new SO2 sonde avoids the SO₂ saturation effects that limit the accuracy of the current sounding profiles with single- and dual-ozonesonde approaches









- Extracted overflight timeseries (50-km radius) for the mean and max SO₂ column centered at Ticosonde sounding sites in the San José, Costa Rica from both OMI PCA TRL and TROPOMI VCD
- Ground-based and balloonsonde as well as OMI and TROPOMI measurements have shown ongoing
 SO₂ emissions from Turrialba Volcano since at least 2005 to the present
- The Ticosonde balloonsonde measurements downstream of Turrialba provide strong and consistent evidence for SO₂ layers centered close to the 3500-m altitude of Turrialba
- While individual pixels can show close agreement in the column SO₂ between integrated notched profiles, there is no correlation between the OMI station timeseries and the sonde columns
- The higher resolution of the Sentinel 5P overflight timeseries does show correlation, particularly for the maximum pixel within each 50-km sample
- There remain other sample challenges, particularly the ~6-hour time gap between launch and S5P overflight
- Finally, the new SO2 sonde avoids the SO_2 saturation effects that limit the accuracy of the current sounding profiles with single- and dual-ozonesonde approaches

NASA PSA



NASA's Terra, Aqua and Aura Drifting Orbits Workshop Novermber 1-2, 2022 (virtual)

https://science.nasa.gov/earth-science/terra-aqua-and-aura-drifting-orbitsworkshop-registration

Day 1: 11 am EDT to 6 pm EDT

Session 1

11:00-11:15: Lucia Tsaoussi (NASA HQ): NASA HQ perspective, background, goals of Workshop

11:15-11:30: Steve Platnick (GSFC, EOS Senior PS): EOSPSO perspective, Workshop structure, how RFI responses were used, Workshop Report.

11:30-11:50: Bryan Duncan (GSFC, Aura PS): Review of mission status and future if extended, major themes of Aura RFI responses.

11:50-12:10: Claire Parkinson (GSFC, Aqua PS): Review of mission status and future if extended, major themes of Aqua RFI responses.

12:10-12:30: Kurt Thome, (GSFC, Terra PS): Review of mission status and future if extended, major themes of Terra RFI responses.

12:30-1:00: Questions/Discussion.

1:00-1:30: Break, East Coast lunch.

Session 2

1:30-3:30: MODIS Breakout 1 (Ocean/Land), Miguel Román (Leidos, MODIS Science Team Leader), Chairperson; Discipline Leads.

1:30-3:30: MLS Breakout, Nathaniel Livesey (JPL, MLS Principal Investigator), Chairperson

1:30-3:30: CERES Breakout, Norman Loeb (LARC, CERES Principal Investigator), Chairperson.

3:30-4:00: Break, West Coast lunch

Session 3

4:00-6:00: MODIS Breakout 2 (Land/Atmosphere), Miguel Román (Leidos, MODIS Science Team Leader), Chairperson; Discipline Leads.

4:00-6:00: ASTER Breakout, Michael Abrams (JPL, US ASTER Science Team Leader), Chairperson.

Day 2: 11 am EDT to 6 pm EDT

Session 1

11:00-1:00: AIRS/AMSU/HSB breakout, Joao Teixeira (JPL, AIRS/AMSU/HSB Science Team Leader), Chairperson.

11:00-1:00: OMI breakout, Joanna Joiner (GSFC, US OMI Science Team Leader), Chairperson.

1:00-1:30: Break, East Coast lunch.

Session 2

1:30-3:30: MISR breakout, David Diner (JPL, MISR Principal Investigator), Chairperson.

1:30-3:30: MOPITT breakout, Helen Worden (NCAR, US MOPITT Principal Investigator), Chairperson.

3:30-4:00: Break, West Coast lunch.

Session 3

4:00-6:00: Summary of workshop findings and deliberations, by Breakout Chairpersons. Discussion. Concluding remarks and what is next, Steve Platnick and Lucia Tsaoussi.

Agenda of Breakout Sessions

TBD