SOIL QUALITY ASSESSMENT THROUGH INTEGRATION OF DRONE BASED REMOTE SENSING AND AI IN ABU DHABI

Bayan Athamneh^{1,2}, Francisco García-Ruiz², Abdul Salam Al Hashmi¹, Rommel De Torres Pangilinan¹ and Emilio Gil²

1 Environmental Quality Sector, Environment Agency - Abu Dhabi, Abu Dhabi Emirate, UAE

2 Department of Agri Food Engineering and Biotechnology, Universitat Politècnica de Catalunya Barcelona, Spain





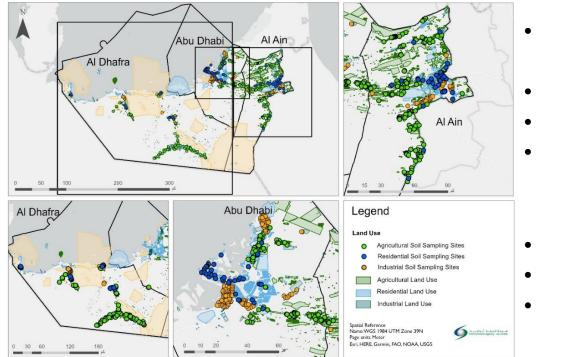
UNIVERSITAT POLITÈCNICA DE CATALUNYA BARCELONATECH Escola d'Enginyeria Agroalimentària i de Biosistemes de Barcelona

ESA Symposium on Earth Observation for Soil Protection and Restoration



SOIL QUALITY MONITORING PROGRAM

Limitations Of Conventional Methods Of Monitoring




- Laboure intensive
- Representation
- Coverage
- Frequency
- TIME
- ♦ACCURACY





DRONES & AI FOR THE CONSERVATION OF THE ENVIRONMENT AND SOIL QUALITY MONITORING




Soil and contaminant spectral characterization in Lab environment



Soil and contaminant spectral characterization in soil archive samples



Soil and contaminant spectral characterization in real field





METHODOLOGY

- Hyperspectral Mjolnir (VNIR+SWIR) hyperspectral cameras in common housing that co-registered pixels in the VNIR and SWIR spectral range, 400-2500 nm in 490 bands
- 3D LiDAR with 360° surround view to capture real-time 3D LiDAR data





165 points
328 soil samples
- 0-5 cm
- 5-10 cm



Collecting Soil Samples to Calibrate the Results of Spectral Images





60 m



30 m



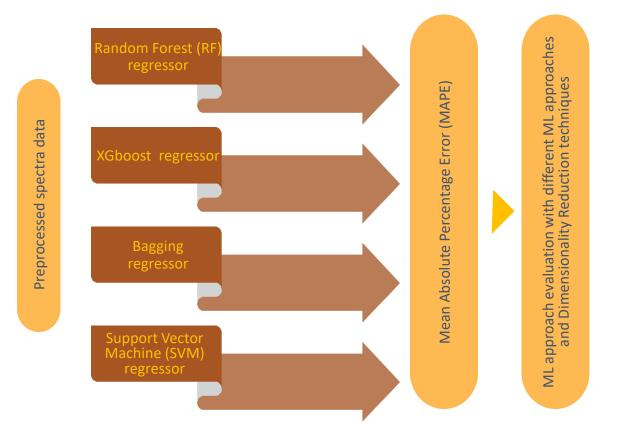




DIFFERENT AI MODELS USED

- Random Forest (RF):
- XGBoost:
- Bagging Regressor:
- Support Vector Machine (SVM):
- Dimensionality Reduction Techniques:
- Mean Absolute Percentage Error (MAPE):
- Preprocessed Spectra Data

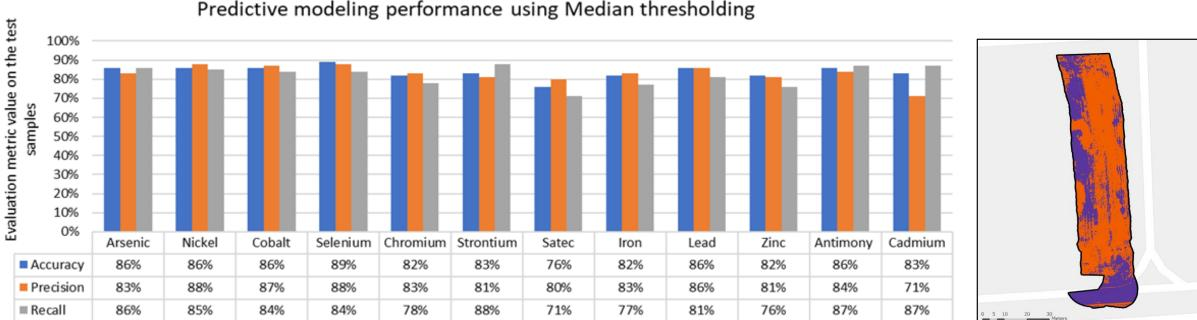
Our comprehensive approach involves evaluating multiple ML approaches and dimensionality reduction techniques to identify the most effective strategy for predicting heavy metal contaminant concentrations.





PRELIMINARY RESULTS OF BINARY CLASSIFICATION OF HEAVY METALS

Random Forest (RF)



Predictive modeling performance using Median thresholding



CONCLUSIONS

- Low concentrations of contaminants lead to unbalanced datasets
- Although the soils are quite homogeneous, debris can introduce noise in the signal
- The influence of physicochemical properties (e.g. texture, structure, ECe, pH and color) could generate interferences
- Binary maps generated using Remote Sensing can help to detect and react timely to contaminated areas for remediation

SOIL QUALITY ASSESSMENT THROUGH INTEGRATION OF DRONE BASED REMOTE SENSING AND AI IN ABU DHABI

Bayan.Athamneh@ead.gov.ae





UNIVERSITAT POLITÈCNICA DE CATALUNYA BARCELONATECH Escola d'Enginyeria Agroalimentària

ESA Symposium on Earth Observation for Soil Protection and Restoration