

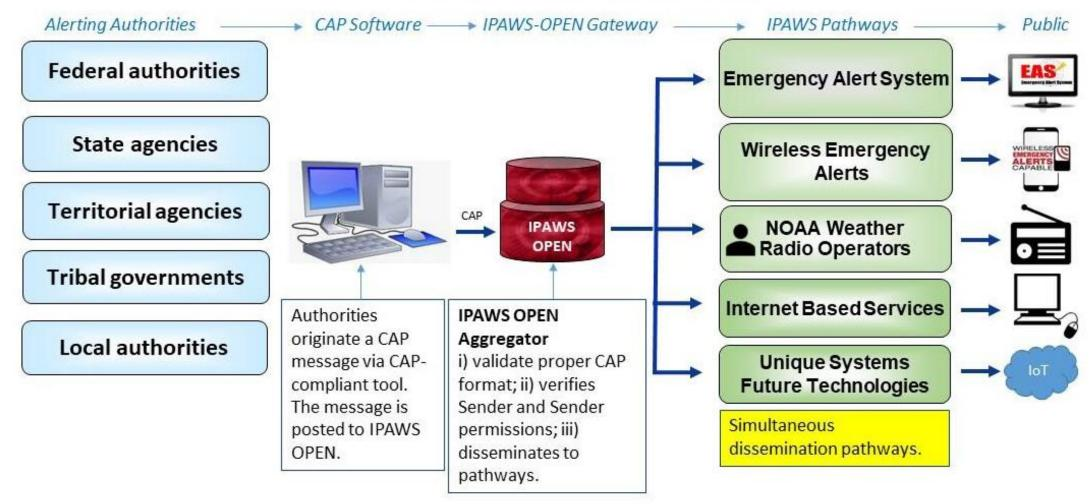
by Wisconsin Emergency Management, 1/27/22

Presentation Overview

- IPAWS 101: What is it? / Dissemination streams / Sign-up process INFO FOR CURRENT IPAWS USERS:
- Non-Weather Emergency Messages (NWEM) now active at NWS
- Wireless Emergency Alert (WEA) Features and Overshoot Issue
- Common WEA Errors + New Silver Alert WEAs
- 2021 Use of WEA Messages in Wisconsin
- Waukesha County Lessons Learned using WEA



IPAWS Alerts via EAS, WEA, NWS, Websites IPAWS Architecture



Wisconsin Counties using IPAWS

Now up-and-running: (34 counties / 47%) Adams Barron Brown Burnett Calumet Chippewa Columbia Dane Dodge Douglas Dunn lowa

Jefferson

Kenosha Langlade Manitowoc Marathon Menominee Milwaukee Outagamie Ozaukee Pepin Pierce Portage Racine Rusk Sauk

Shawano St. Croix Taylor Walworth Waukesha Waushara Winnebago

<u>Authority in-progress:</u> (2 counties / 50%) Grant La Crosse

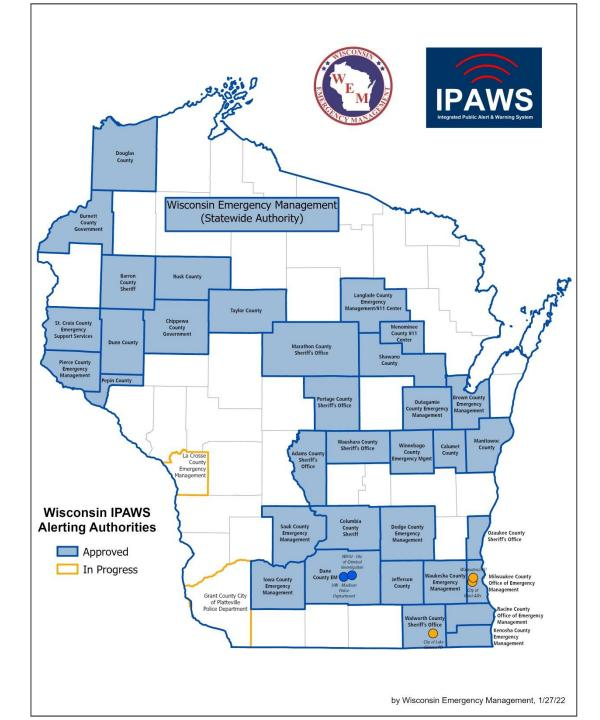
Per FEMA as of 1/6/22

IPAWS

Integrated Public Alert and Warning System

WEM REGION		TOTAL	IPAWS	IN
			Active	PROCESS
SE (Waukesha)	[8 counties]	7	7	0
EC (Fond du Lac)	[14 counties]	7	7	0
WC (Eau Claire)	[13 counties]	7	6	1
SW (Madison)	[13 counties]	6	5	1
NE (Wausau)	[13 counties]	5	5	0
NW (Spooner)	[11 counties]	4	4	0

As of 01/06/22



Non-Weather Emergency Messages (NWEM)

- NOAA Weather Radio now carries NWEM you send via IPAWS .
- May be called "NWEM", "HazCollect" or "NWS" in your software.
- Can be sent on its own, or in combination with EAS and/or WEA.
- This is county-wide distribution; it does not recognize polygons.
- The NWEM message will be derived from the Description and Instruction fields you type into your software. They should be a good headline "Description" and a call-to-action "Instruction".
- Be sure your software vendor has the name of your agency in the IPAWS "senderName" field (may be in your software menu) NWEM will say, "...message at the request of... (your senderName field)".

Non-Weather Emergency Messages (NWEM)

Non-Weather Emergency Messages – the process

You've sent your NWEM via IPAWS:

Receive Notification of Incoming Alert in NWS AWIPS

 Opening
 Description
 <

WFO staff review/adjust alert



Places alert message in NWR broadcast suite for alert duration

Parameters	Selected Traveller				
A favoritor lime	Taranitar Ha Hardariulina Tina:	See Ustand	380	41. 14	(#14)
ShiPlane CM	Projecture		atand Tree	Sump las	-
100	Pegneti Norla (prin Dunine	8745	404	Contrast of	-
7998	Sale Race Served Charge Sale Sale Cangery SINENG	e.)	Autom 712	-	-
1, 9, 18 18 18 18 18	Taxand Sea (201) Receipt 6 House Sta . House 5	Same and D	patietter Term (APE)	And Long.	Play Co
1445	Instant water and an annual and help Cleans formulated, an A	#00.nani	DELINITING IN DRIVE	KINE NON.	
den:	and all the shake a second and the second se		34034/57 L2 34/86	KINE HOME	
085	Second 20 47 27 THURSE The Annuarem all Map PAI			2016 1014	Shine .
	INCIDENT STATES CONNENCE Ingines Inteller TyrepolyMaria.r.1		04240712.0108		10
	THE REPAIR AND ADDRESS PRODUCT SAME SHARE SHAR		and the second	10.00	943/1
	Secret 20-49-19 Delative and/5 this Revolution Colored		P#3817 JUINING		- 4
	SHORT STATE CHARACTER SHOT PAR HEATS IN CHARACTER COMMIN		APDAGL TOWARD		1
	might (Field, Mr. 2,044HLX legional Musher Rounds) 4,444H		14343712-06-08		. 8
	Textual of the second s		and o o deal	*** ***	-



https://www.weather.gov/stormready/contact



Wireless Emergency Alert (WEA) Features



- Same system as the Amber Alerts we receive on our cellphones.
- There is no sign-up needed. Most WEA-enabled wireless devices will receive your WEA message within the alerted area.
- WEA alerts reach locals, as well as visitors, right in their pocket!
- WEA uses a special channel that is separate from voice and text channels, so WEA alerts will normally get through, unaffected by any congestion on the networks.
- However, WEA will only reach about 75% of targeted handsets.
- Missed alerts could be due to issues with the carrier's network, or individual handset reception, a call-in-progress, or user opt-out.

WEA Overshoot beyond Targeted Area

On November 30, 2019, the FCC implemented "WEA 3.0"...

- The new FCC rule says: Cellular carriers must deliver messages that are specified by a circle or polygon (1) to an area that matches 100% of the target area (2) with no more than 0.1 mile overshoot.
- (2) Controlling the overshoot relies on new cellphone software. Customers typically keep phones for 3 years, and FEMA estimates currently only 34% of phones have the new anti-overshoot software so this will take time.
- (1) Carriers now send WEA to more cell towers than previously, to be sure they comply with the FCC's "100% coverage of targeted area" rule.
- (=) So many more phones with older software are over-alerted by the FCC 100% coverage rule started before adequate penetration of new software.
- Overshoot is not the fault of Alert Originators who can do nothing to remedy this FCC lack of thought – only passing time will resolve this issue.

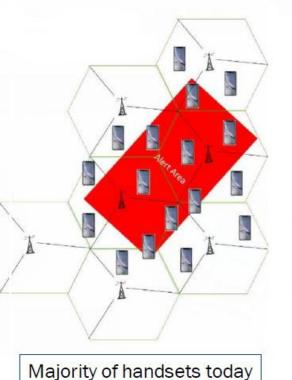
WEA Overshoot beyond Targeted Area

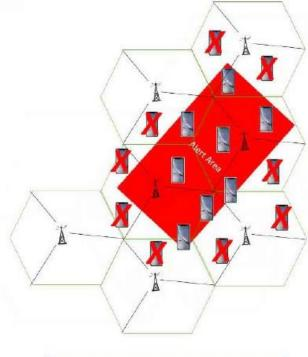
WEA Geo-Fencing

The facts:

- Device Based Geo-Fencing
- Approx 34% handsets today support capability
- Location services must be enabled
- Expect bleed-over
- Message content should identify targeted area/audienc
- WEA testing
- Carriers will continue to impro
- Technology will catch up







Handsets in the future

Common WEA Errors

- Urgency, Severity and Certainty must be at top settings for WEA, Urgency = Immediate or Expected, Severity = Extreme or Severe, Certainty = Observed or Likely. (otherwise, WEA will not work!)
- Drawing polygon or circle outside of permitted area
- Criss-crossing or unclosed polygons (let software close it for you)
- Using GIS shape files or drawing freeform polygons that contain more than the WEA maximum of 100 points/vertices
- Failure to Update or Cancel a WEA when the incident ends [Cell towers repeat WEA every few minutes until your expiration]
 - Cancel = Cell towers stop sending initial message / is not seen on phones
 - Update = Cell towers replace initial message with new one / is seen on phone

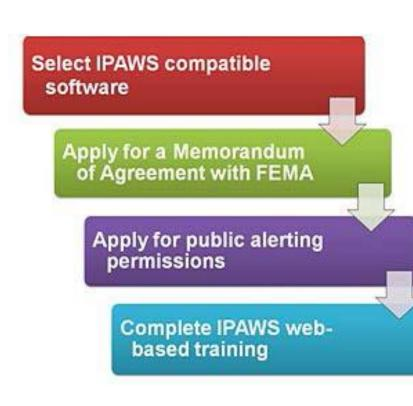
Common WEA Errors + New Silver Alert WEAs

- Limit the WEA polygon to the area needed. (Some Wisconsin counties have sent a WEA to the entire county for an incident on 1 city block.)
- Only use EAS for a wide-area emergency. (Some Wisconsin counties have issued an EAS message for an incident on 1 city block not advised!)
- Some counties have been given oversized polygon ability by their vendor, but still be careful not to draw polygons that extend outside your county. Again, keep the polygon as small as practical.
- As of 12/08/21, the Wisconsin Dept. of Justice was granted the authority to issue WEAs for Silver Alerts that meet certain criteria (subject is on foot, missing less than 24 hours, issued for 5-mile radius, only from 8AM-9PM. To date, no subject has met the criteria and no Silver Alert WEAs issued.)

2021 Use of WEA Messages in Wisconsin

Agency	WEA Messages	Number of Incidents
National Weather Service	70	58
Waukesha County	41	15
NCMEC (Amber Alerts)	19	9
Brown County	7	3
Racine County	4	2
Kenosha County	3	2
Outagamie County	2	1
Columbia County	1	1
Winnebago County	1	1
In 2020:		
Ozaukee County	2	1
Calumet County	3	1
Walworth County	1	1

47% of Wisconsin Counties are on IPAWS



County Sign-up Process Details:

- Usually an annual fee charged
- Send form to ipaws@fema.dhs.gov
- State must grant permissions
- County person must take FEMA training course IS-247
- Contact Paul Hughes for "Steps to Sign up" guide.

Advanced IPAWS Course: Effective Messaging

	🎯 FEMA 🛛	Emergency Management Institute	9	
Frequently Asked Questions		IS-251: Integrated Public Alert and Warning System (IPAWS) for Alerting Authorities		
		Course Date	TAKE THIS COURSE	
		6/12/2014	Interactive Web Based Course	
IS-251: IPAWS for Alerting Authorities		Course Overview The integrated Public Alert and Warning System (IPAWS) Program Management Office designed this course to provide Alerting Authorities with an increased awareness about Collaborative Operating Groups (COGs)—how they are issued, their structure, their capabilities, and	TAKE FINAL EXAM Please note that the IS Program now requires a FEMA SID to be	
Increases skills to draft more effective		their responsibilities, and skills to draft more appropriate, effective, and accessible warning messages using best practices in alerting. Course Objectives: Upon completion of this course, you will be able to:	used instead of your SSN. If you do not have a SID, <u>register for one</u> <u>here</u> . <u>Take Final Exam Online</u>	
messages.		 Have an increased awareness about Collaborative Operating Groups (COGs)—how they are issued, their structure, their capabilities, and their responsibilities, and Have skills to draft more appropriate, effective, and accessible 	NOTICES Test questions are scrambled to protect test integrity	
Optional additional IPAWS training course, beyond required IS-247.		Primary Audience The Alerting Authorities Prerequisites		
		None CEUs: 0.2 Course Length: 2 hours		
		2 110015		

Report on WEM IPAWS Working Group

- Formed in January 2019.
- Initial focus on establishing alerting roles and responsibilities during multi-jurisdictional events.
- Exploring how to keep all counties, both IPAWS-enabled and non-IPAWS counties, aware when IPAWS alerts are issued.
- Encourage IPAWS during exercises.

WEM Duty Officer and IPAWS




- Contact WEM Duty Officer 24 / 7 for IPAWS assistance & origination
- Know what you want to message you know what is going on
- Have you considered additional options? Social media? Twitter?
- FEMA requires all COGs to perform monthly proficiency tests
 - Some counties have been suspended in WI
 - FEMA has begun the suspension process post COVID
- Draft with MS Word Pad or some simple text editor NOT WORD !
- Use IPAWS Lab team for assistance and exercise ideas
 - (844) 729-7522 IPAWS Lab 24/7/365
- We'll be in WEM Tech Talk, 2:45-4:00PM today, in Ironwood room.

Wisconsin County Live Mode IPAWS Testing

Current IPAWS Live Mode EAS Tests being conducted in Wisconsin:

Day of Week	Time (Central Time)	Agency
Mon – Every Monday	11:00 AM	FEMA – sends statewide
Wed – First Wednesday of month	10:00-10:15AM	WEM – sends statewide
Wed – First Wednesday of month	11:00AM	Milwaukee County OEM
Wed – First Wednesday of month	12:10PM	Dane County
Wed – Second Wednesday of month	12:01AM + 10:30AM+ 5:30PM	Waukesha County
Sat – Third Saturday of the month	10:45 AM	Kenosha County

** These are <u>in addition to</u> monthly proficiency tests ** Contact Gary Timm for Guidance Document on starting testing.



Waukesha County Lessons Learned



- WEA Alerts are continuously re-broadcast by cell towers
 - Need to issue an UPDATE or CANCEL if incident ends before expiration
- Templates don't work for them
 - Waukesha prefers check list such as:
 - Description of location, requesting agency, detail of what action is required by public
- Each agency needs a decision tree
 - Who is your approving authority? Your IC? Command on scene? PSAP Supervisor?
- Consider alternate methods like reverse 911
- Public education is key before WEA use
- What tips do Alert Originators in the audience have to add?

Questions?

Remember....

For 1-on-1 consultation on IPAWS stop by to see us...

WEM Tech Time

Today: 2:45PM – 4:00PM

Room: Ironwood

<u>Paul Hughes</u>, State Communications & Warning Officer Wisconsin Emergency Management PaulD.Hughes@Wisconsin.gov

<u>Gary Timm</u>, Broadcast Chair Wisconsin EAS Committee GTEAS@sbcglobal.net

<u>Chris Becker</u>, Operations Manager Waukesha County Communications cbecker@waukeshacounty.gov