


Climate adaptation and Flood resilience through digital tooling

Global Flood Risk Tool – Flood risk assessment tool

March 2021 Matthijs Bos

Floods have tremendous impact on society



← Europoort



Global Flood Risk Tool - Digital 'Resilience' tooling

- Online service: Flood Risk calculations through cloudbased computing platform based on 5-steps approach
- Fast calculations: inundation and damage calculations within a minute instead of hours
- Visually attractive: User interface is interactive, visually attractive and understandable for non-experts to stimulate stakeholder dialogue during real-life sessions.
- Enables decision-making: GFRT to be used for scenario modelling to support decisionmaking on business cases for different climate scenarios





5-steps approach



Hazard & Damage maps: in 2050 +35cm SLR







Return period: 10 years

100 years

1,000 years

10,000 years

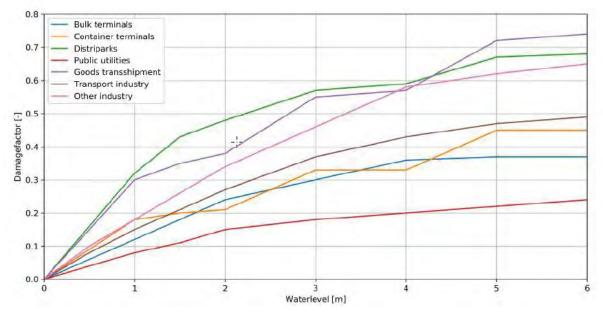
March 2021

Economic input parameters

Land use map, Land values and damage curves (obtained from literature and stakeholder consultations)



Value Sector Bulk terminals €443 Container terminals €696 €886 Distriparks Public utilities €1583 €886 Goods transshipment €633 Transport industry Other industry €633



Sources:

* JCR, 2017. Global flood depth-damage functions: Methodology and the database with guidelines, Huizinga, De Moel and Wojciech: https://publications.jrc.ec.europa.eu/repository/handle/JRC105688

* Tebodin, 1998. Schade bij inundatie. By Rijkswaterstaat

March 2021

Hazard & Damage maps: in 2050 +35cm SLR

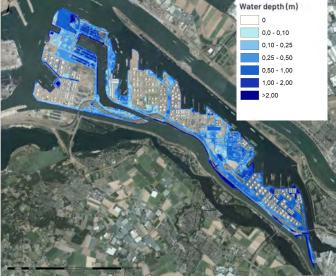




Return period: 10 years

100 years





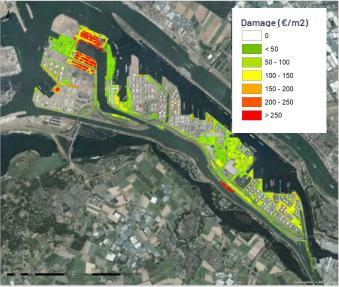
10,000 years

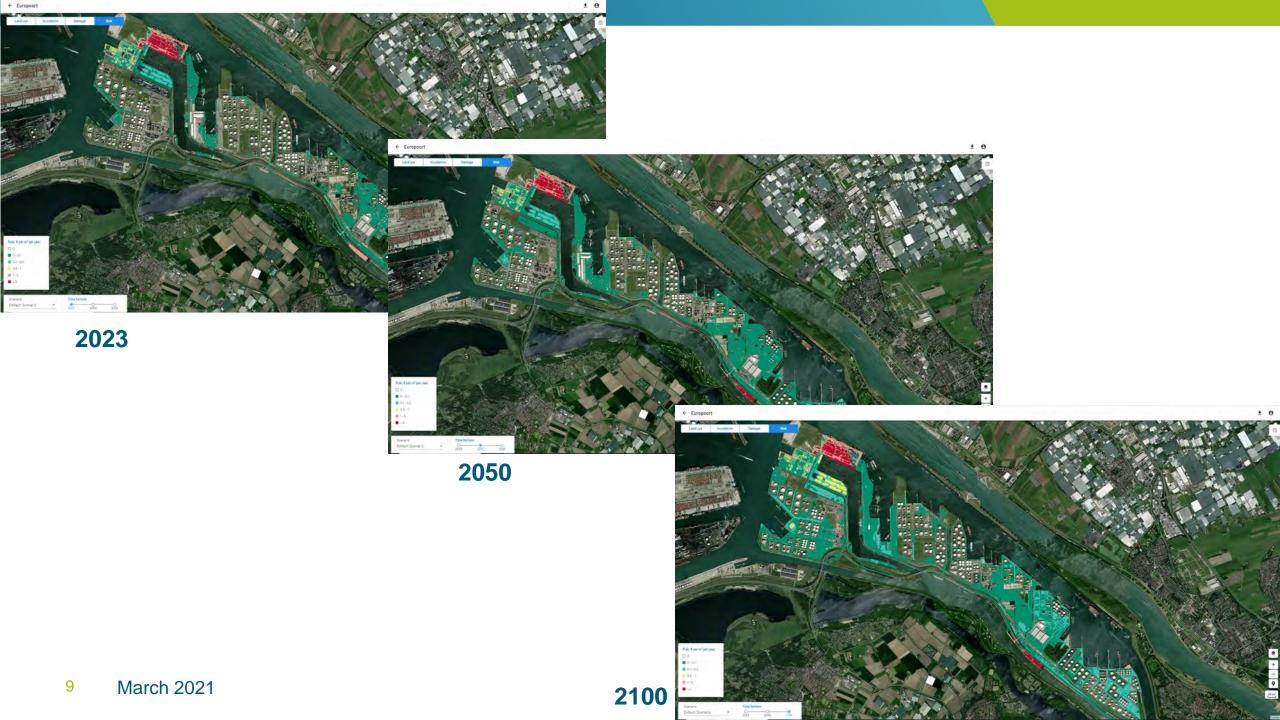




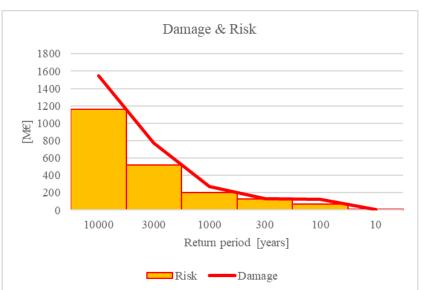


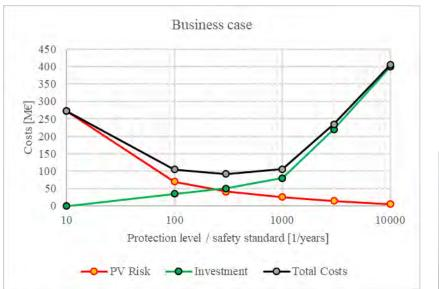
1,000 years




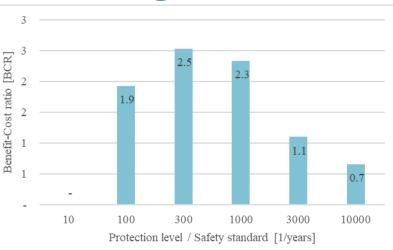


Benfits, measures & business case modelling

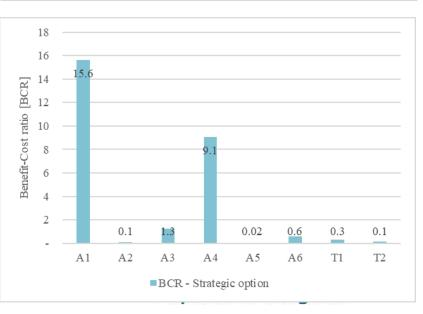








Benefit-Cost Ratio



Preferred strategy through MCA and CBA approach

Multi-Criteria Analysis (qualitative) :

- technical (e.g. adaptive to climate change, effectiveness, does it require relocation, does it have stakeholder support, replicable and scalable);
- economic/planning aspects (e.g. urgency, consistent with policy and plans, does it stimulate the economy);
- socio-economic (e.g. protect people affected, reduce risk on losing lives, benefiting women or minority or vulnerable groups);
- environmental impacts (e.g. disturbance or destroys habitats).



Cost-Benefit Analysis (quantitative)

- Optimum Protection level (% avoided damage);
- Net present value (NPV) and Benefit-cost ratio (BCR) on strategic options.



Reference projects: Adaptation strategies & investment proposals

Port of Rotterdam

Sector of Rotterdam	SHIPPING	DOING BUSINESS	OUR PORT	PORT AUTHORITY	NEWS	CONTACT	KNOWLEDGE	PRESS	EN 🗸	С	WORLD BANK GROUP
HOME + OUR I	PORT > OUR THE	EMES) A SAFE PORT									. SVC 0

Flood Risk Management

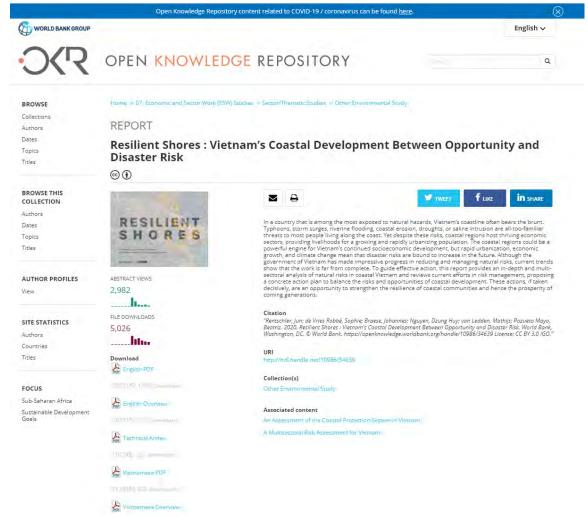
We are committed to ensuring that the port and its environs are safe, healthy and appealing. We aim to counter climate change while ensuring that the port area makes a significant contribution to Dutch prosperity and employment.



The risk of flooding will rise in the Port of Rotterdam and the surrounding areas over the decades ahead as a result of climate change, and in particular the rise in sea level. Current climate scenarios foresee a sea level rise by 2100 of between 35 and 85 cm compared to 1990. The great economic significance and the presence of essential and vulnerable functions in the port area mean that research into the consequences is desirable.

The area inside the dykes is protected by a network of dykes and barriers. This does not hold for the areas outside the flood defence system. Here, residents, businesses and the owners of assets are themselves responsible for taking measures to limit the consequences from flooding and for any damage that results from this.

WB: Vietnam Coastal Districts



Thank you!

More information online: LINK

Blog: Providing protection and security through our Global Flood Risk Tool

MARKETS

GLOBAL FLOOD RISK TOOL

COMPREHENSIVE FLOOD RISK ANALYSIS AT YOUR FINGERTIPS

The distal Flood Risk Tool (GRTF) is Royal HadkoningBHV's cloud-based platform that eleivers accounts and comprehensible flood risk analysis and recommonal investment properties to related risk on listing lives and economic damages. The online tool has been developed inhouse by a multidisciplinary team comprising experts with geospatial, software development and flood risk experiment.

GPRT conducts a thorough flood risk assessment and delivers a set of customed solutions if the identified flood risk is considered solutificant. The output is generated immattely (also for multiple operations) with large actents of 2020/km and gind allied for meshiphing), and the tool is set up in such a way that it can easily connect to, integrate or exchange with other services, tools and models.

Clients who are currently using the tool are port authorities and international financial institutes

The benefits of the Global Flood Risk Tool are:

 Interactive, visually attractive, geospatially distributed flood risk, and understandable user interface for non-experts

CONTACT US Matthijs Bo: Consultant Filode Alla Adanagement and Caezola Ingelmenting Rettendam, Ni. = 15/0 (44) = 15/0 (44) = 15/0 (44) Social Housege

SERVICES INSIGHTS PROJECTS CAREERS Q & DOMA = MENU

Flood Risk Management Modelling and Design

RELATED SERVICES

For more information please contact:

Matthijs Bos MSc

Product Owner Global Flood Risk Tool Matthijs.bos@rhdhv.com

Bram Evers MSc

Consultant Hydrology & Hydraulics Bram.Evers@rhdhv.com

Ric Huting MSc

Expert Flood risk management Ric.Huting@rhdhv.com