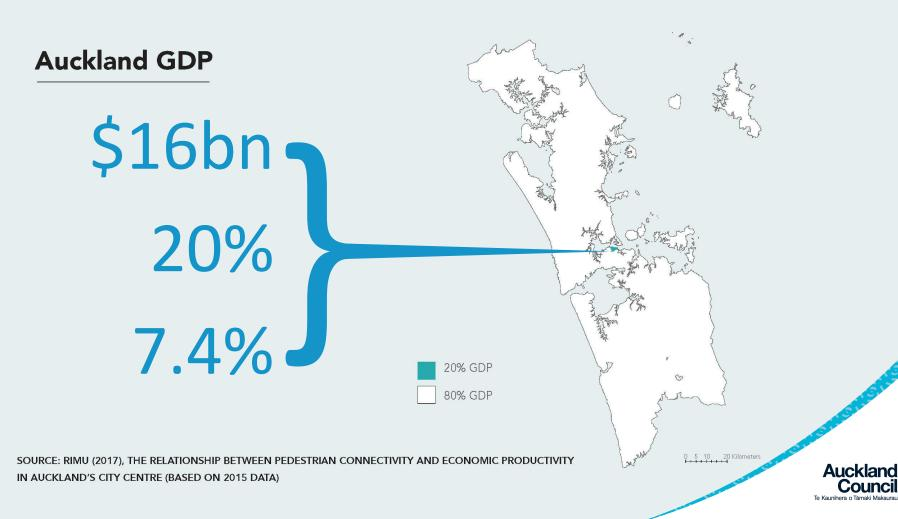
Reshaping Auckland City Centre



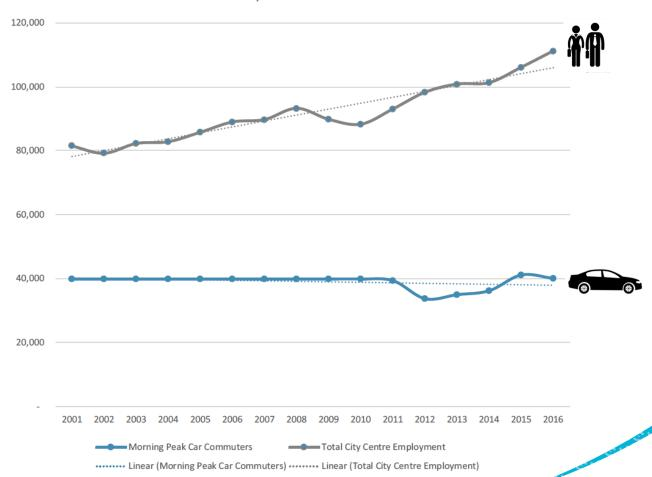
Daniel Newcombe

Manager Strategic Projects – Central Access, Auckland Transport (with Tim Fitzpatrick – Auckland Design Office, Auckland Council)



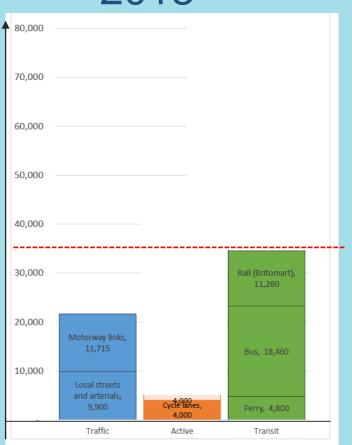


Total employment vs. morning peak private vehicle commuters Auckland City Centre 2001 to 2016





Transport capacity
to Auckland City
Centre per hour











Elliott Street

Clients: Auckland Council / Auckland Transport Design Consultants: Boffa Miskell Ltd.





Elliott Street

Clients: Auckland Council / Auckland Transport Design Consultants: Boffa Miskell Ltd.





O'Connell Street Clients: Auckland Council Design Consultants: Boffa Miskell Ltd.





O'Connell Street Clients: Auckland Council Design Consultants: Boffa Miskell Ltd.





O'Connell Street Clients: Auckland Council Design Consultants: Boffa Miskell Ltd.







THE FORT STREET AREA



H39%
INCREASE IN HOSPITALITY
SPENDING

140%

INCREASE IN FOOT TRAFFIC

97 %

WILL USE THE AREA AS OFTEN OR MORE THAN BEFORE

91 %


USERS WERE COMPLIMENTARY ABOUT THE CHANGE



Te Ara I Whiti: The Lightpath

Clients: Auckland Council/Auckland Transport/NZT Auckland Design Consultants: LandLab/MonkMackenzie.

Auckland Council



Te Ara I Whiti: The Lightpath

Clients: Auckland Council/Auckland Transport/NZTAuckland Design Consultants: LandLab/MonkMackenzie.







Auckland | Design Office | *



5 years

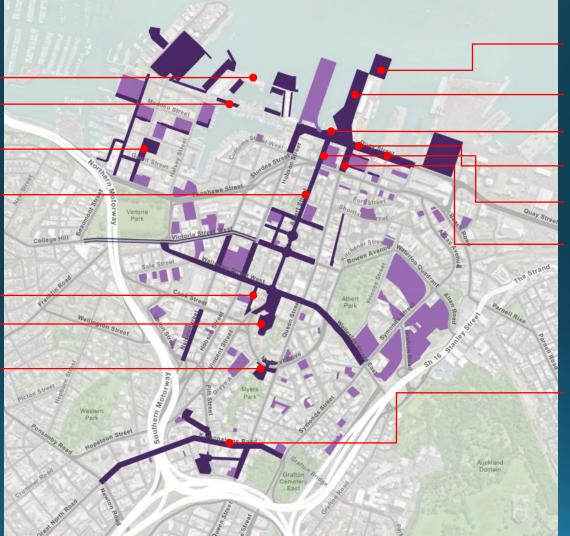
America's Cup Village
Wynyard Crossing

Wynyard Common

Albert Street Enhancement

Federal Street
Aotea Centre

Myers Park



Cruise Infrastructure

Ferry Terminal Redevelopment

Downtown Public Space

Quay Street

New Bus Stations

Lower Queen Street

Karangahape Road Cycleway & Enhancement

Public sector

Private sector (Building Consents)

10 years

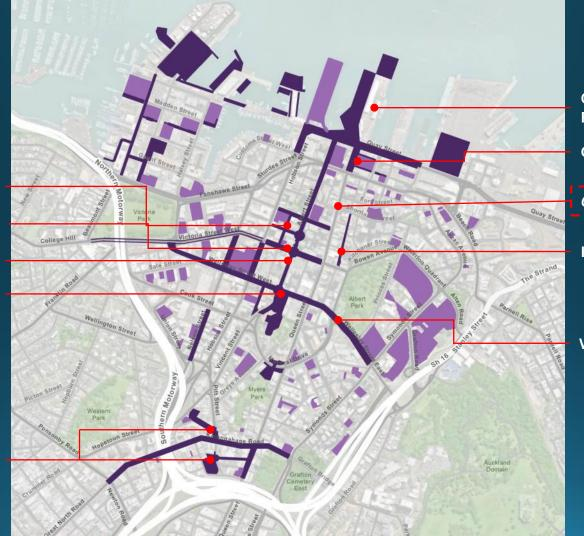
Federal Street

Victoria Linear Park

Albert Street
Enhancement

CRL Aotea Station

CRL Karangahape Station



Queen's Wharf Redevelopment

CRL Britomart Station

Queen Street LRT

High Street

Wellesley Street Bus Corrido

Public sector

Private sector (Building Consents)





Swanson Ranui Sturges Rd.

Henderson Baldwin Ave Kingsland

Sunnyvale Mount Albert

Glen Eden New Lynn

Mt Eden

Morningside

Kingsland

Light Sunnyvale Mount Albert

Avondale Mount Albert

Minute Journey

Fruitvale Avondale





MINUTE JOURNEY

Karangahape
























PRESENTED BY

PRADA












Asia-Pacific Economic Cooperation



Auckland Council and Auckland Transport working together to refresh City Centre Masterplan

Digital Plan

Combined, updated and digitised online version of City Centre Masterplan and Waterfront Plan.




A world-class destination that excites the senses and celebrates our sea-loving Pacific culture and maritime history. It supports commercially successful and innovative businesses and is a place for all people, an area rich in character and activities that link people to the city and the sea.

Māori Outcomes

Mana Whenua Kaitiaki Forum:

1) Developing aMana Whenua Outcomes Plan for the City Centre

2) Integrating it into the CityCentre Masterplan







Grafton Gully

- Better Port-Motorway links
- Improve connections to eastern suburbs
- Improve walking & cycling environment
- Unlock landholdings
- Enable regional rail
- Respond to Ports Master Plan

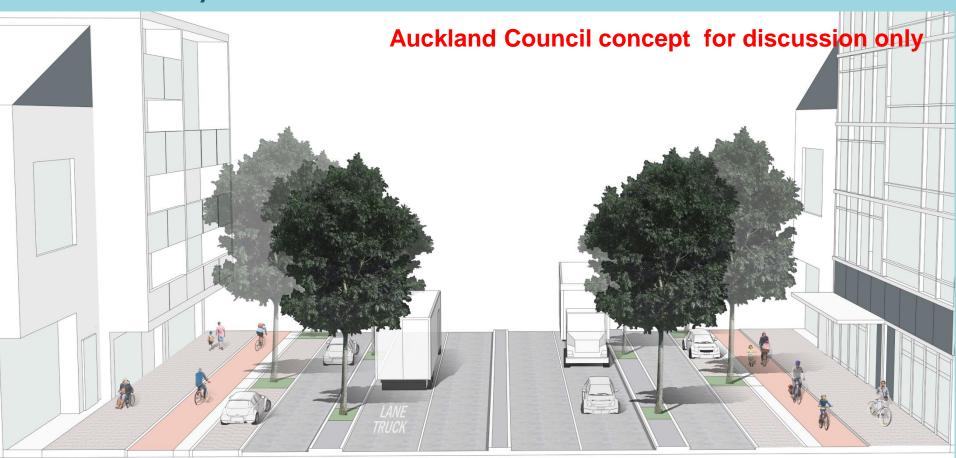


Grafton Gully

- Better Port-Motorway links
- Improve connections to eastern suburbs
- Improve walking & cycling environment
- Unlock landholdings
- Enable regional rail
- Responds to Ports Master Plan

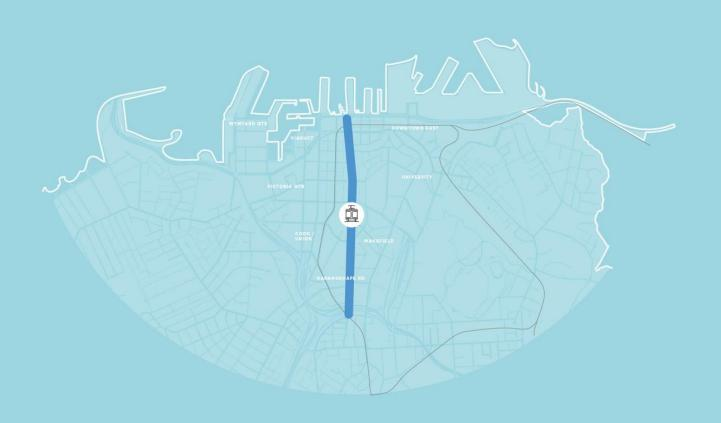


Grafton Gully






LIGHT RAIL IS COMING





LIGHT RAIL IS COMING



THIS MEANS CHANGE FOR QUEEN STREET



THAT'S GOING TO NEED TO FIT IN WITH OUR OTHER PLANS



WHILE MEETING OTHER CITY CENTRE TRANSPORT NEEDS



Access FOR Everyone



Motorway (Ring Road)

Queen Street Valley



Learnings:

Massive change going on

Collaboration is critical

Can't wait to see how this turns out

Thank you.



