

# Taking people on the journey through storytelling

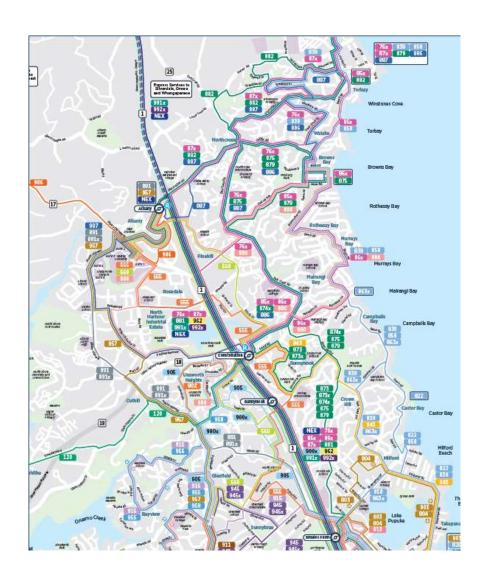






### They say a picure paints a thousand words

**But sometimes there needs to be some explanation** 







# People can struggle with change

We need to take them on the journey







# What is replacing the route 839?







There won't be a route 839 any more, everything is changing. Where do you travel on the 839?







### I travel on the route 839







Okay, where do you go to and from on the 839?







# It takes me along Aberdeen Road







Do you go to or from Aberdeen Road?







# No but the bus goes along there





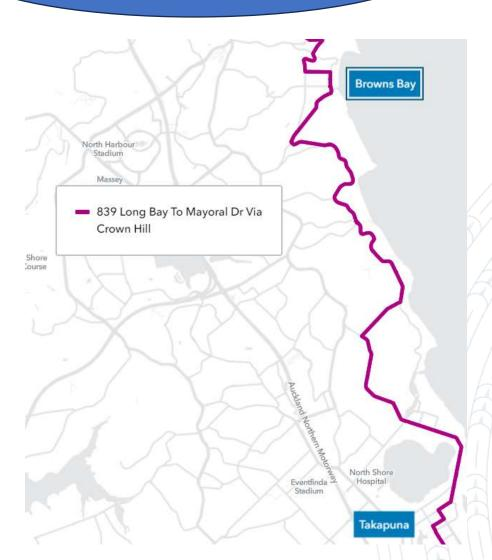


Where do you get on and off the bus?





Oh, I get on at Takapuna and get off at Browns Bay







### Okay!

You will be able to get the new route 83
It will be more direct, it will be quicker because it will use the busway and it will run every 15 minutes all day, 7 days a week





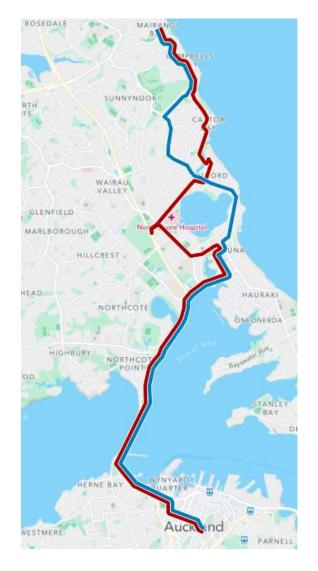


Okay, that sounds like it will work for me, I will give that a try

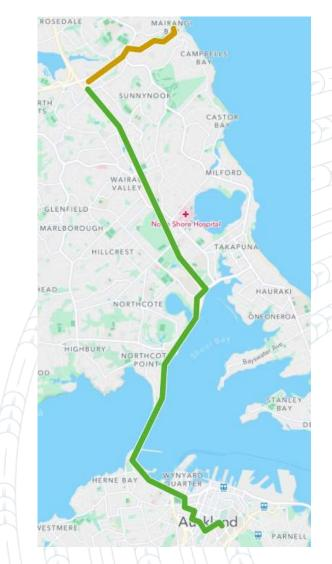


# Changing the way people think (well, trying to)

### "I used to have a direct bus"



- It was considered direct because it was a one-seat ride with no transfer required
- The new route requires two buses but is actually direct
- I described as how you would drive if you were in a car





# Changing the way people think (well, trying to)

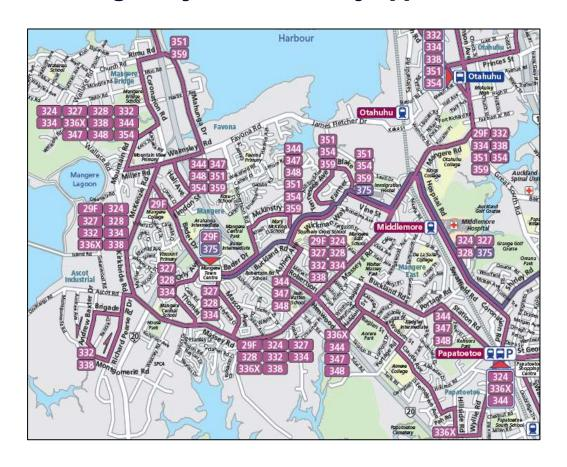
"Your network is all about feeder services to go to the city"

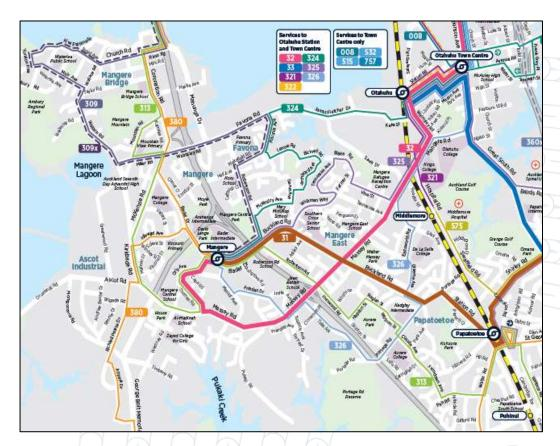




# **Number of routes versus frequency**

### Things may not be as they appear







In print



From Sunday 8 July 2018 Auckland's central suburbs will have a new bus network. Most current services will change.

- · New bus routes
- · New route numbers
- · New timetables
- · Some bus stop changes
- · School bus changes from Term 3.

### Need help?

- Go online AT.govt.nz/newnetworkcentral
- Call us on (09) 366 6400
- Come to a New Network public information event, listed inside this brochure.



# Prepare for the bus changes



Lise the map inside to see how you are affected.



Use our online Journey Planner, the AT Mobile App or a paper timetable to check your new bus times.



Look for an information poster at your bus stop or on our website to see if your stop is changing.

# Get ready for the first week

If your route is changing, we suggest you:

- Allow extra time for your journey and take an earlier bus than usual.
- Talk to AT ambassadors who will be helping you at busy bus stops.

These changes are part of a simpler, more integrated public transport network that's being implemented for the whole of Auckland.



### In person





### Through the media



Torbay's Michelle Smit says she will definitely be another car on the road if the new network does not work for her.

# Bays lose direct services

### KENDALL HUTT

Bays say upcoming bus route bus only. changes will drive them back into their cars.

directly into the city.

"I'm not optimistic at all and Peeperkoorn, a regular bus user, bus stop.

stop closures and 25 bus stops miles," Peeperkoorn said. Commuters from the East Coast changing from general to school-

From September 30, six bus only two months to go, no one make things very difficult. services from the area will feed knew exactly where they would into stations on the Northern be, as Auckland Transport had further than usual, and there is Busway, rather than running still not finalised timetables or only one bus I can take from released new bus stop locations.

In Torbay, route changes three." will more than likely head back would mean some residents to using a car," Torbay's Mark would have to hike to the nearest

"If you live down a side street,

Residents also faced three bus tough, vou'll have to walk for work would be simpler, more

Fellow Torbay resident Michelle Smit said she would While there would be 28 new definitely be another car on the bus stops built in the area, with road, as the new network would

Albany and right now there are

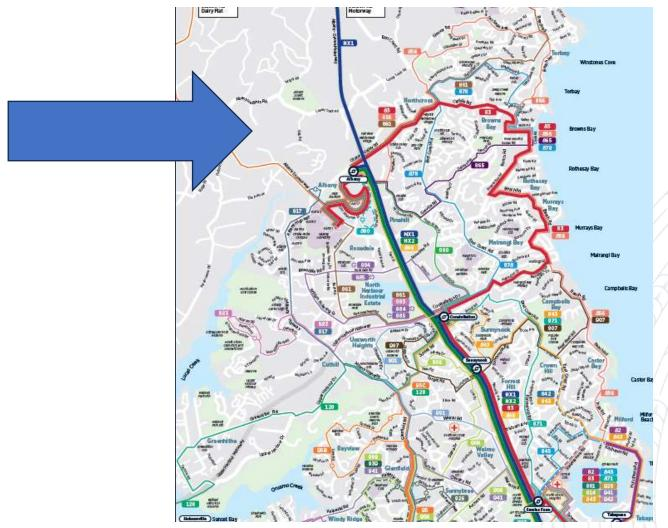
Auckland Transport's James Ireland said, although commuters might have to trans- which roads buses used, Ireland fer to another hus, the new net-

frequent and more reliable.

"Some of the current routes that travel directly to the city centre are long and winding, which is an inefficient way to use the resources and doesn't "I would have to walk a lot give customers the best service possible."

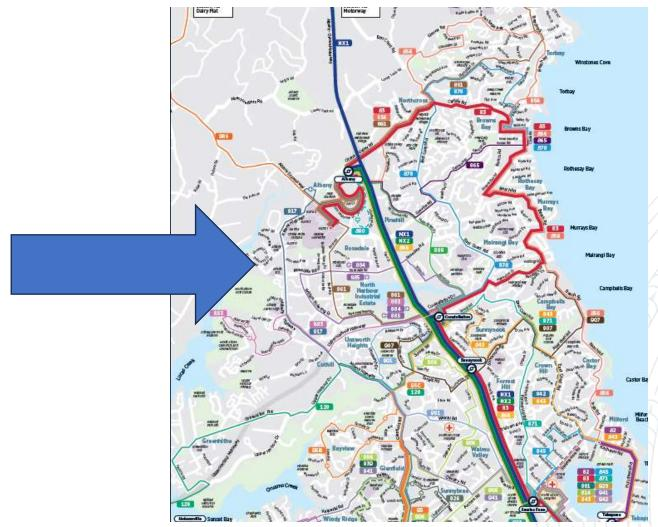
Although, under the "hub and spoke" model, there were fewer individual routes but more buses, more frequently, there had been "very little change" to













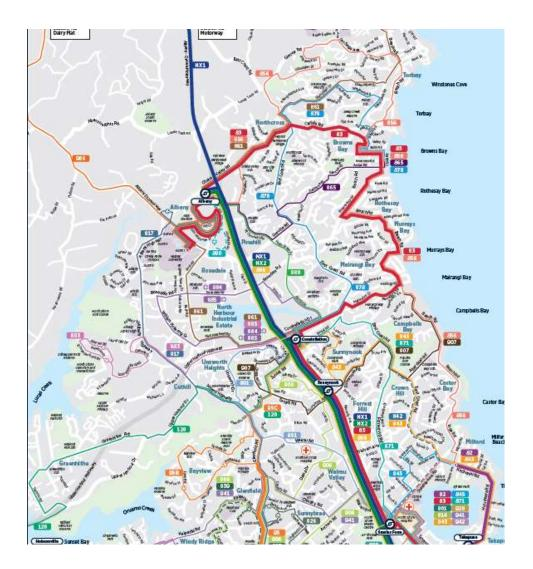








### Through the media



### FROM THE EDITOR



Kia ora - Auckland Transport planner and one-time bus driver Dave Hilson visited our office to explain the new bus routes. We have covered some of the issues for people in the East Coast Bays, but Dave encourages people to give it a go when the new routes start on September 30. The new routes draw on data and take into account public feedback, cost and practicalities, such as available kerbside space in the city. Auckland-wide, the changes will see a 15 per cent increase in the number of buses, travelling a third more kilometres for a cost increase of 7 per cent. Positive changes include frequent northern express buses and more frequent, simplified routes for the majority. There will be buses meeting every ferry in Devonport. In Beach Haven, a bus runs directly to Glenfield. bus stops will be on a consistent side of the road or station platform. There will be a steady stream of buses to the hospital. There's even one windy route around Milford that takes into account 44 per cent of patrons in those streets are Super Gold Card users. AT will look out for major issues and review services, if needed. So, let us know, if you have major issues. - Jodi Yeats



### Through the media



### RENEE CLAYTON

Jus services that were in chaos at the start of the week are returning to normal after excess asses were taken away from a Sorth Shore station.

On Monday, but passengers seported gridlock at Mairangi Jay's Constellation Station lastng up to 15 minutes, after Auck and Transport (AT) made not work changes on Sunday.

In response, AT on Tuesday excended 3) bases and by evenmy composition had eased and a dream of bases were moving hrough the station.

Monday's backing was caused by 180 bases travelling from conrsl Auckland to the North Show seween 4pm and 7pm, AT such.

Acadeland Tesosport's James reland said the station couldn't tope with the numbers, as it was if capacity during the afternoon



Suses were backed up at the Constellation Drive station on the first weekday. of the new North Share bus network. THE SAME WAS INSTRUCTION OF THE STATE OF

peak, and had about three buses arriving every minute.

"We always have more than we need just in case it gets busy. many, so we removed some to Monday make it run more smoothly."

Albany resident Arnold Sing uses the station doily and was by Tuesday impressed with how quickly things had turned In this instance we had too around following the chaos of

Yesterday we were sur-

counded by buses, it was madness. Tuday has been so much better, it is nood to see that something was done about it quickly."

Auckland Transport group manager metro service delivery Stacey Ven Der Potten seid the buses that had been suspended will be available as back up in the coming week and temporary traffic management would be there to direct bus drivers to the right stop.

"We are committed to making this work and we apologise to our customers for any disruption during this major charge."

A new north-bound platform will be constructed on the other side of the busway at Constellation over the next few years to. improve capacity as part of the Northern: Improvements project.

All has touted the new net work as simpler.

There were fewer routes, but bases were more frequent, particularly between 7am to 7pm. seven days a week.

Throughout the North Share there were 78 routes running 2545 trips each weekday.

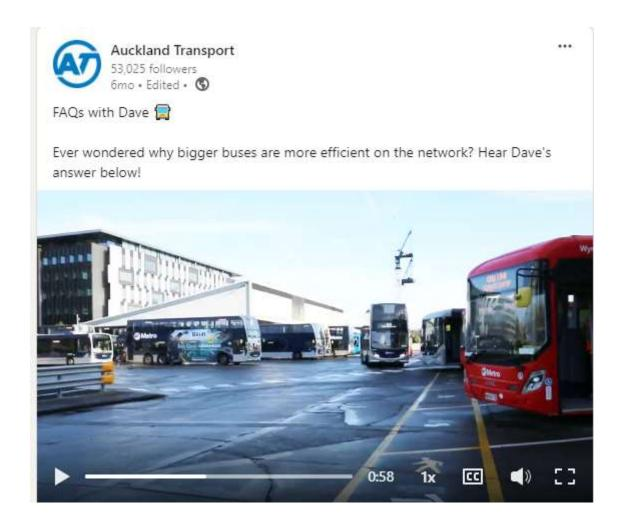
With the change in network there are 55 mores running 365% trips each weekday.

The new network, which came into operation on Sunday, includes a second Northern Express, the NX2, from Northern Busway stations to Wellesley St. and the city centre universities every five minutes at peak times. and every 10 to 15 minutes at other times.

Devemport residents have a direct route to the Northern Busway with a new his stopping Corridor at Akoranga Station, Beach Haven residents can get to Glenfield using a single bus, via Kaiplriki Rd.



### Through social media

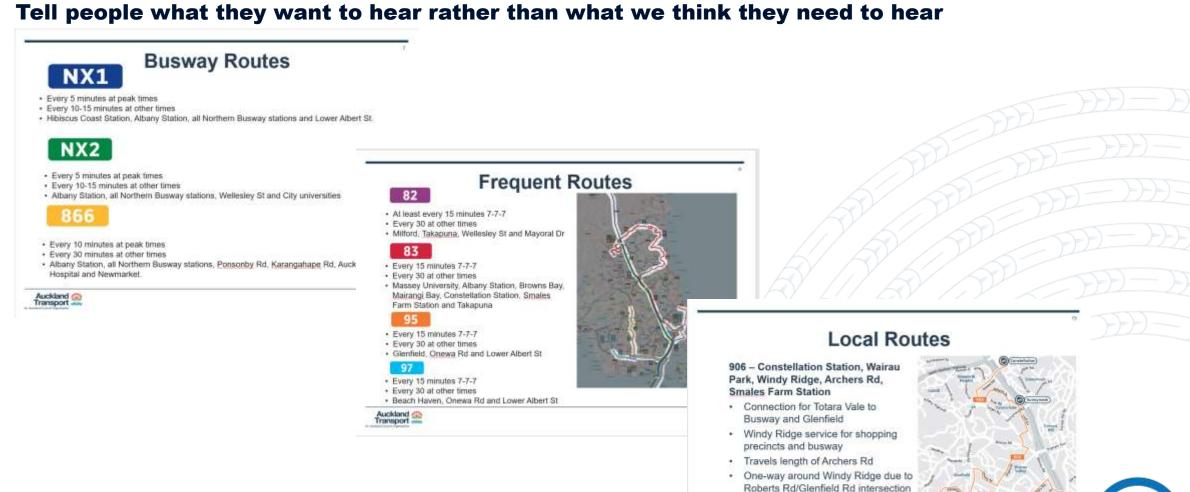


Just discussed this at our agency today; one of the most frequentlyasked questions from the public we serve!

Well done. This needs to be well understood. A bigger vehicle moves more people than a smaller vehicle and this in turn will enable higher densities and footfall.



### How do we tell the story?

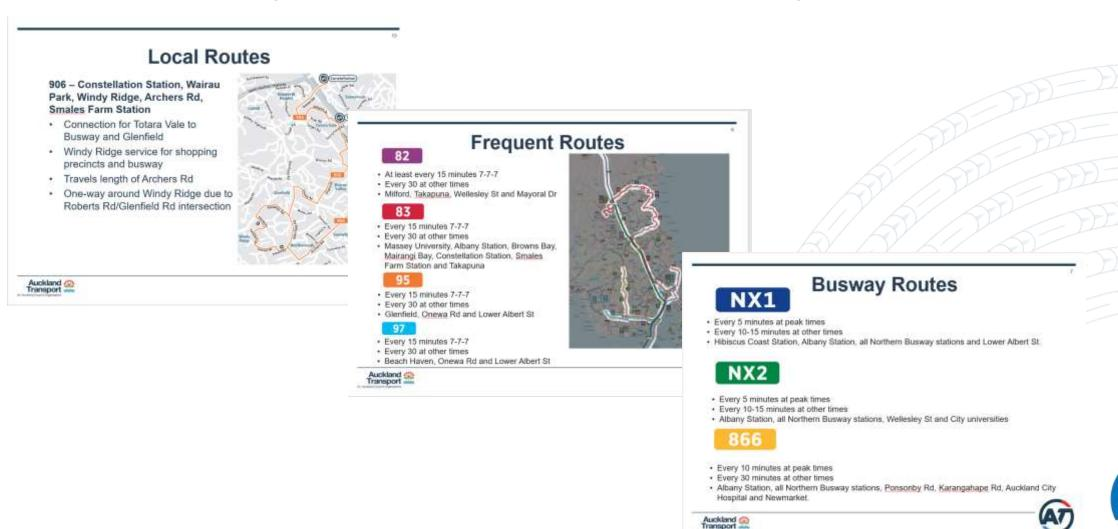






### How do we tell the story?

Tell people what they want to hear rather than what we think they need to hear



### Look for the story in the background

Sometimes the impacts of what we do go beyond the obvious





# The WWW of taking our customers on the journey

What are we doing/changing?

Who will be affected?

Why are we doing what we are doing?



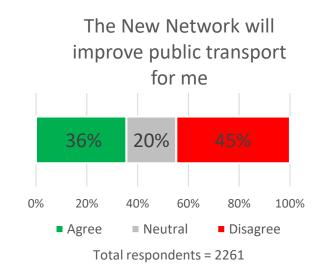
### How well did we explain the why?

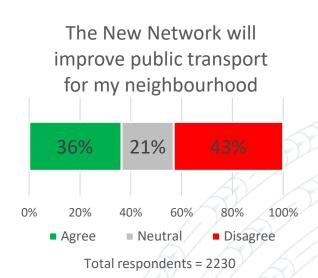
### Question 8

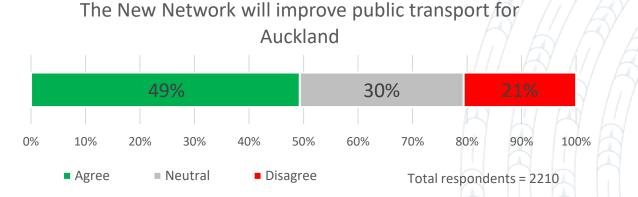
How do you feel about each of the following statements?	(Please tick)	Agree	Neutral	Disagree
The New Network will improve public transport for me				
The New Network will improve public transport for my neighbourhood				
The New Network will improve public transport for Auckland				



# How well did we explain the why?











# Thank you

