
The Sausage or The Sizzle:

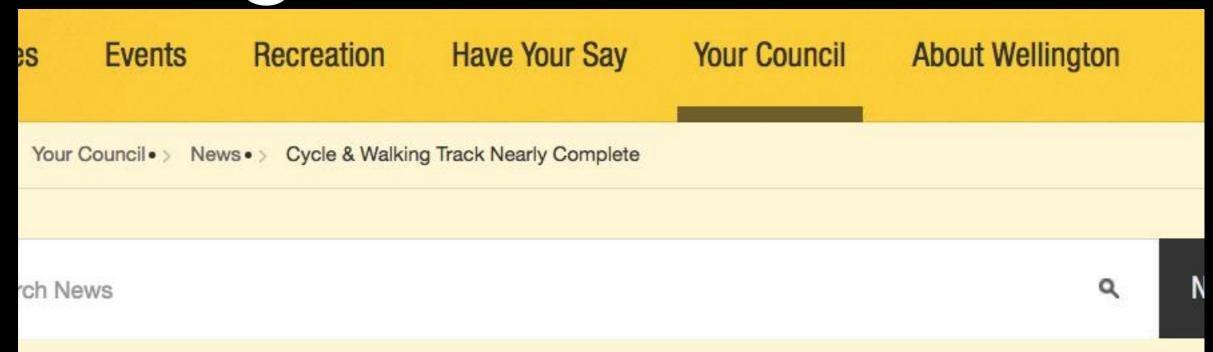
how we talk about reshaping streets



"sausage"



"sausage"



Cycle & Walking Track Nearly Complete

5 December 2013

Wellington's new five-kilometre walking and cycling track linking Tawa and Porirua is in its final stages of development and should be finished by March next year.

"sausage"

Listen About your Council Awards and ceremonies Council Meetings and Papers Council Meetings Live & Schedule Have your say International Relations News Plans, publications and bylaws Projects Civic Precinct redevelopment projects Cycleways and shared paths Beltway Cycleway Eastern Bays Shared Path

You are here: Home > Your Council > Projects > Cycleways and shared paths > Wainuiomata Shared Path

Our City

Your Council

Wainuiomata Shared Path

Leisure & Culture

A new shared path connecting the wider Hutt Valley with Wainuiomata.

On this page:

Services

- ➡ What's this project about?
- → How the community benefits from the Shared Path Project
- → Where are we at?
- → How can you find out more?

What's this project about?

The completion of the Wainuiomata Hill Shared Path is a key project in providing a safe and integrated network for commuting and recreational purposes under the current strategy, Walk and Cycle the Hutt 2014 – 2019.

The aim of the project is to provide a consistent, connected and safe shared path between the wider Hutt Valley and Wainuiomata for pedestrians and cyclists. In its present state the steep and winding 80kph road has no safe facility for cyclists and pedestrians.

"sizzle"



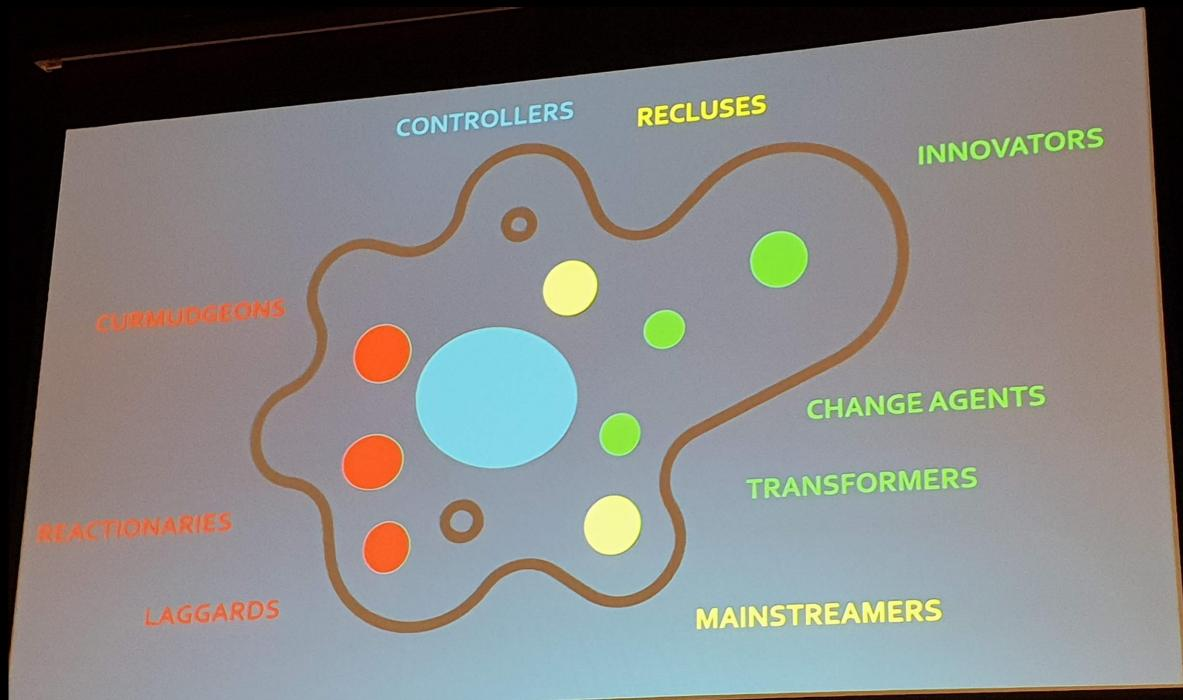
"sizzle"

Starting from outcomes creates political support and can also deliver external funding

"sizzle"



why is sausage-centric discourse bad?



why is sausage-centric discourse bad?



why do we do it?



why do we do it?



easy ways to talk better



easy ways to talk better





Fix the Bl@@#* traffic! Jody, Pyes Pa

Simon Wilson: How dare Auckland Transport pit schoolkids against cyclists

22 Feb, 2019 5:00am

⊙ 6 minutes



674
people given feedback

How would you rate the Newtown Connections area for people getting to/from:

- the city (weekday)in/around the area
- the city (weekend)
- surrounding suburbs

for people walking?

for people riding bikes?

for people in cars/on motorbikes?

for people using the bus?

The bigger the colour block, the higher it rates for that

take back to work





LET'S TALK

Isabella Cawthorn

