



A decade of change

Claire Covacich

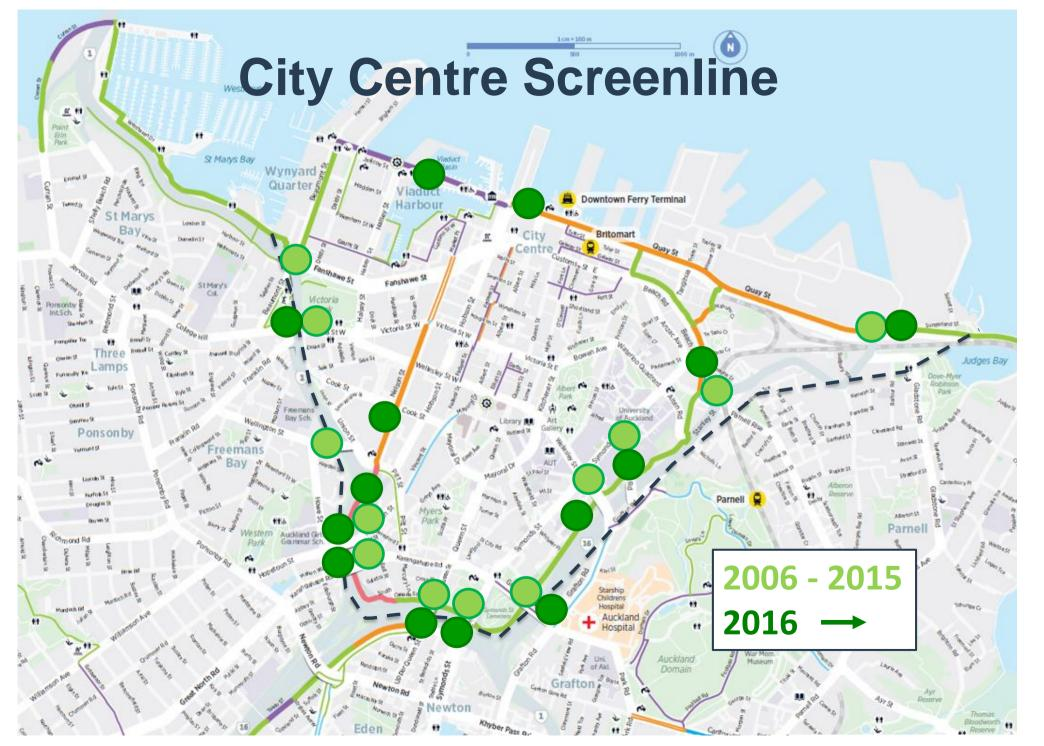
Principal Walking & Cycling

Design Specialist

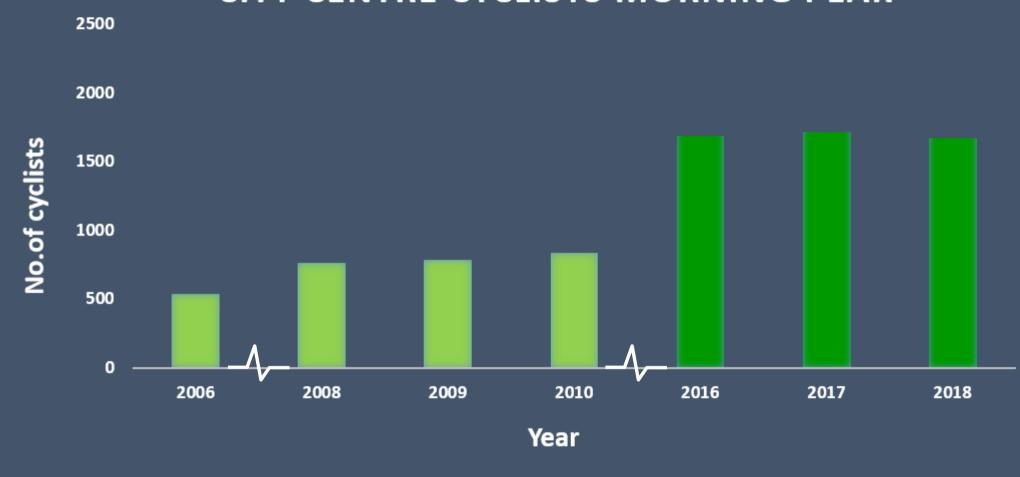








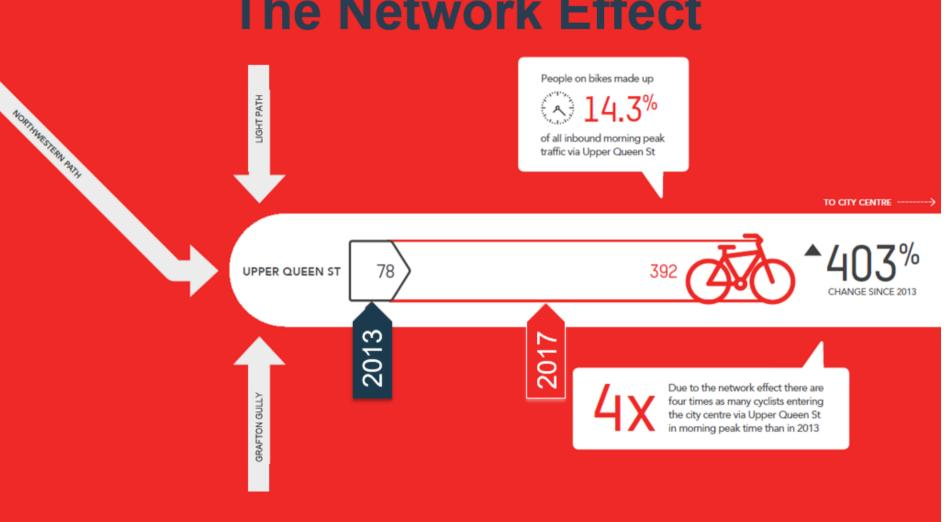
CITY CENTRE CYCLISTS MORNING PEAK







The Network Effect



Auckland Cycling Account





A decade of change – What? How? Why?



- Infrastructure, provision, promotion
- Evolving design
- Funding, policy, planning
- Social influence
- Opportunities





Infrastructure
























End of trip facilities







Changing design approach





Safety in design







Policy and planning





2018-2028





Funding

Then

Now

2005 RLTS:

\$420m over 30yrs

2010 RLTS:

\$200m over 30yrs (all TDM, c&w)

2018 RLTP: \$136m over 10yrs

(just capital)









Changing society - cool people cycle

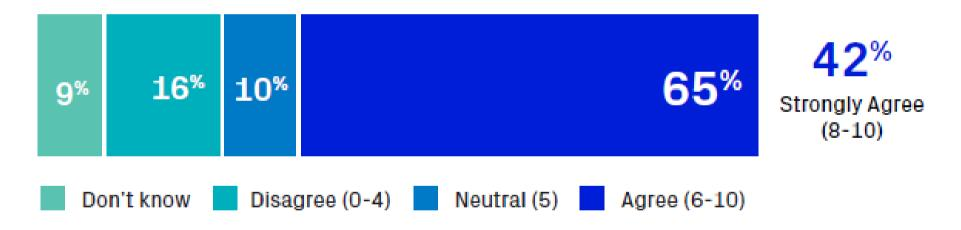






Cycling attitudes 2018

CYCLE LANES & CYCLING PATHS ARE GOOD FOR MY COMMUNITY AMONGST ALL AUCKLANDERS*







A decade of change – What? How? Why?

More!





Still many opportunities

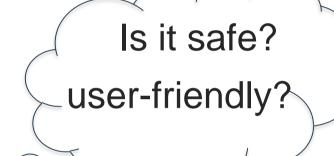
- Waitemata Harbour crossing
- 10 year UCP
- Many inner city links
- Connections to strategic links
- Rail stations, ferry terminals





Biggest opportunity

Planning, designing, engineering from a user-perspective




















References

- Auckland Cycling Account 2018
- Measuring and growing active modes of transport in Auckland, TRA 2018
- AT monthly cycle monitoring
- ARTA Regional cycle monitoring (2006-2015)
- ARC Screenline 70



