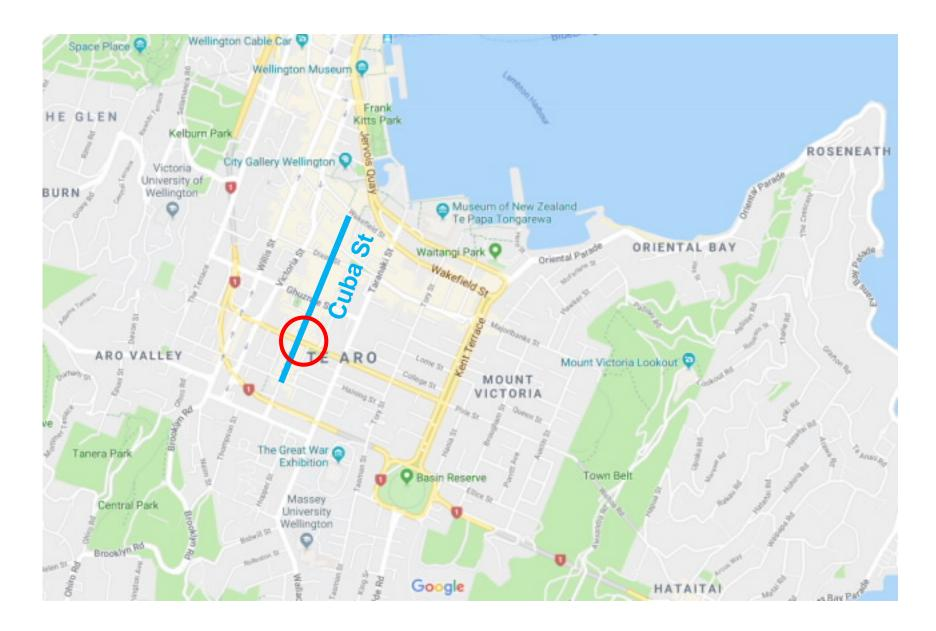
"Then"

Road Space Allocation – Through the Lens

David Huang Transport Engineer/ Planner

21 March 2018









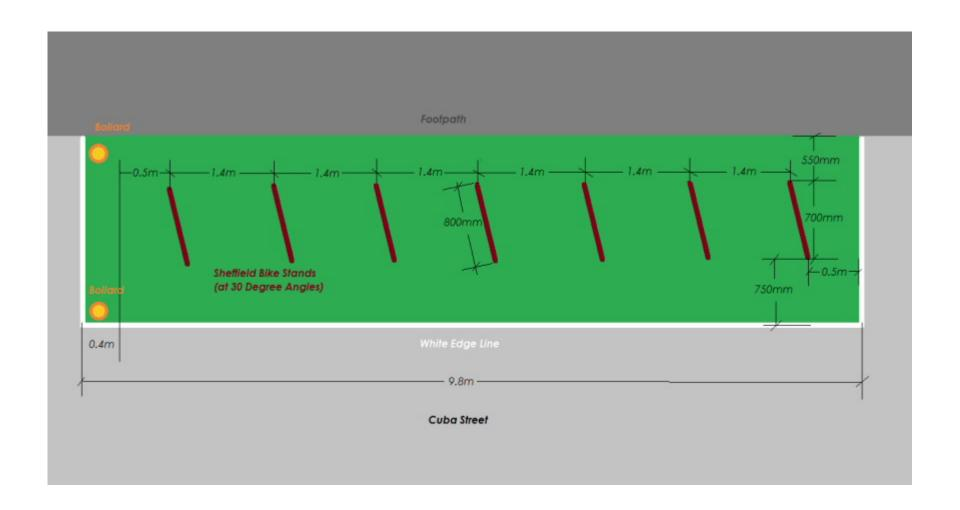















"Outrageous! You can't touch our car parks. Bike parking should always stay on the footpath. I've never in my life seen anything more stupid than this! This never existed in Wellington and I will make sure it will never do."

















































ORIENTAL PARADE HERD STREET TO FREYBERG POOL

DRIENTAL DARADE THE STATE OF TH








OPTION 9.1

OPTION 10










































Ponsonby, Auckland 1971 (Photograph by Marti Friedlander. Auckland Art Gallery Toi o T maki.)














Corner of Riddiford/Rintoul Streets, Newtown, Wellington 2017 JACOBS (Credit: Alastair Smith)



Corner of Riddiford/Rintoul Streets, Newtown, Wellington. Circa 1909-1911 (Credit: National Library)





Corner of High/Colombo/Hereford Streets, Christchurch. Early 1950's (Source: unknown)






Tamaki Drive, Auckland.

Early 1970's (Source: Sir George Grey Special Collections, Auckland Libraries)





Hall Street, Newtown, Wellington. 1958





Thank you.



