
Safe Speeds for All







Insightful solutions. Empowering advice.



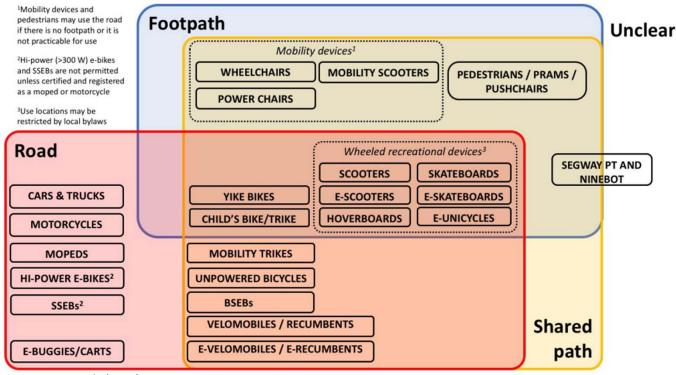
Photo: Tim Hughes, NZTA







Existing Road Allocation

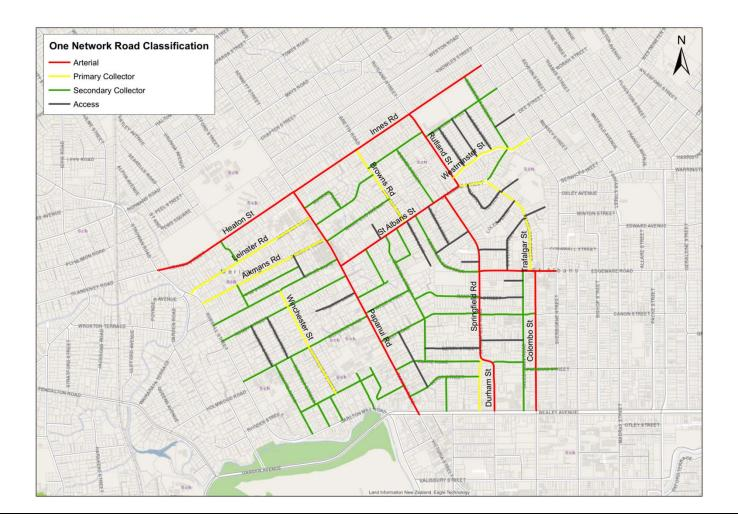


Source: ViaStrada (2017) RR621



Rethink allocation of urban space to accommodate various modes and set safe speeds for all road users




























Appropriate infrastructure and Safe System speed zones depend on:

- Placemaking function
- Modal hierarchy
- Volume of users
- Desired level of service
- Road dimensions







Thank you!

Contact

Haris Zia

Principal Transportation Engineer www.abley.com

haris.zia@abley.com

020 4019 8839

