**How GIS** helped simplify a speed limit community discussion







## Change

The way speed limits are set has changed...

Speed Management Plan instead of Bylaws



### Joint Regional Transport Committee

Tasman District Council together with Nelson City Council

Consultation on a Draft Speed Management Plan ended in February (over 2000 submissions!)

The Plan is aimed to come in 2024





### Safe and Appropriate

Waka Kotahi / NZ Transport Authority (NZTA)



One Network Framework (ONF)
An evolution of the One Network Road Classification (ONRC)





### Original request

Maps of selected Townships and Schools to include in the Draft Speed Management Plan document







## Urban Options

VE ARE PROPOSING FOUR OPTIONS FOR THE URBAN AREA:				
URBAN ROADS	OPTION A	OPTION B	OPTION C	OPTION D
Outside schools (within 100m of boundary)	30	30	30	30
School neighbourhoods	50	30	40	30
Selected town centres and tourist areas	50	30	40	30
Local urban streets	50	50	40	30
Urban connector streets with separated cycle facilities	50	50	50	50



## Rural Options

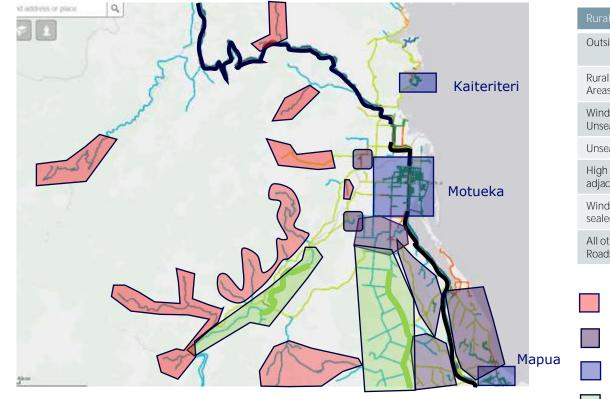
ie speeds in Option 4 reflect SAAS and Internation	iai best practice.		ny.	SAAS
RURAL ROADS	OPTION 1	OPTION 2	OPTION 3	OPTION 4
Outside schools	30-60	30-60	30-60	30-60
Rural residential areas	100	50-60	50-60	50
Unsealed rural roads (winding or narrow)	100	60	80	60
Unsealed rural roads	100	100	80	60
High risk roads and adjacent roads	100	80	80	60-80
	100	100	80	60

### Markups

#### **Tasman Rural: Motueka Valley**

#### **EARLY MARKUP**

#### Option 2: High risk, winding unsealed and rural residential



Rural Roads –	2					
Outside Schools	30- 60	See school map				
Rural Residential Areas	50- 60					
Winding and Narrow Unsealed Rural Roads	60					
Unsealed Rural Roads	100					
High Risk roads and adjacent areas	80					
Winding and Narrow sealed Rural Roads	100					
All other sealed Rural Roads	100					
Winding or narrow unsealed roads						



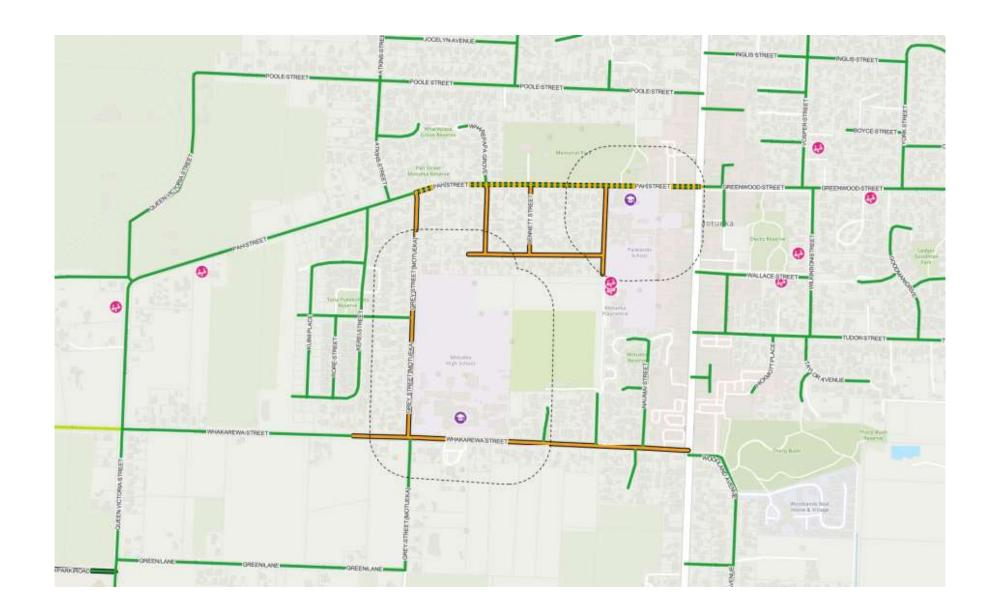




80km/h Zone








### BUILDING THE FOUNDATIONS



### Targeted Maps





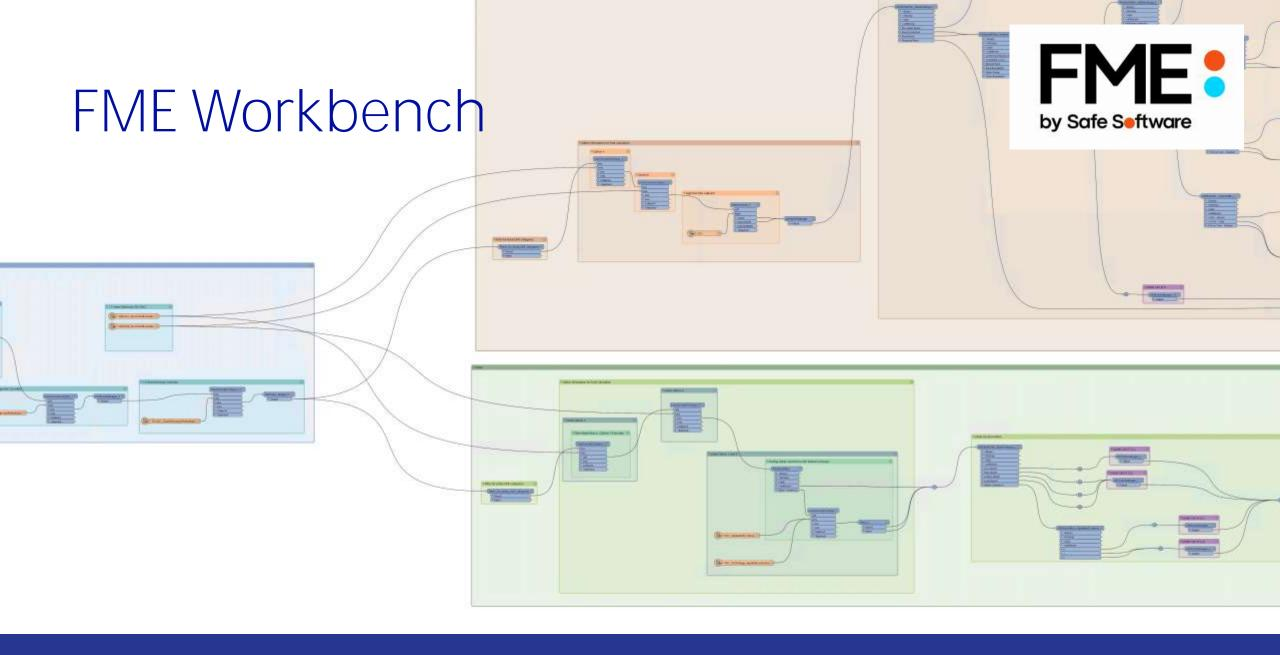


## Logical Model







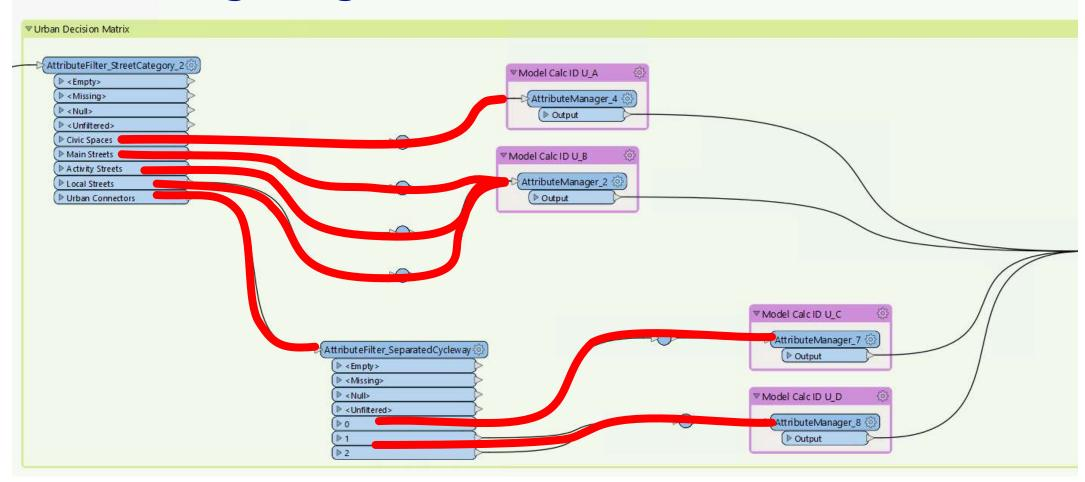








## Visualising Logic

























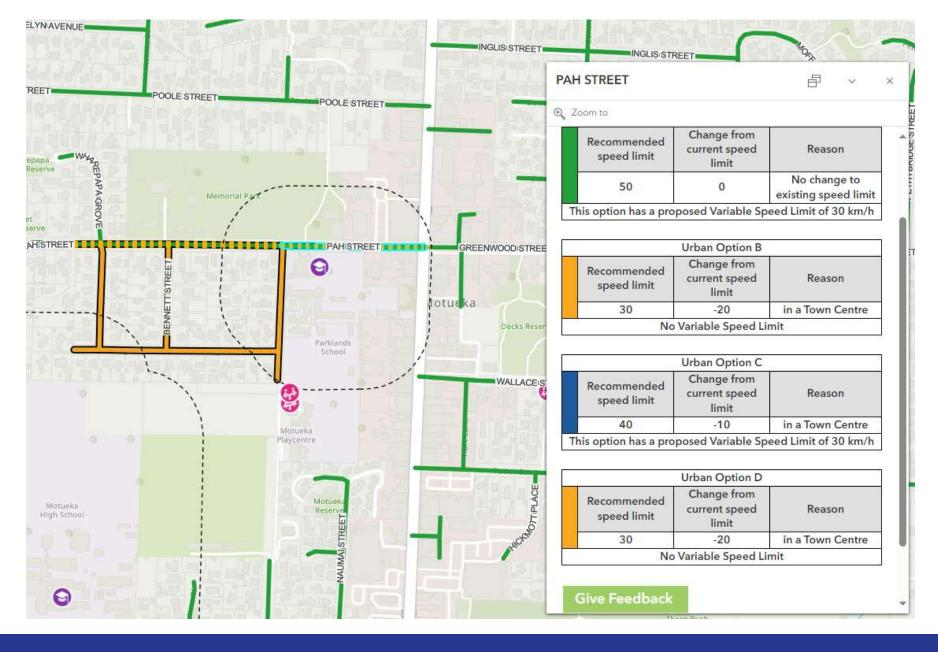


### USER EXPERIENCE



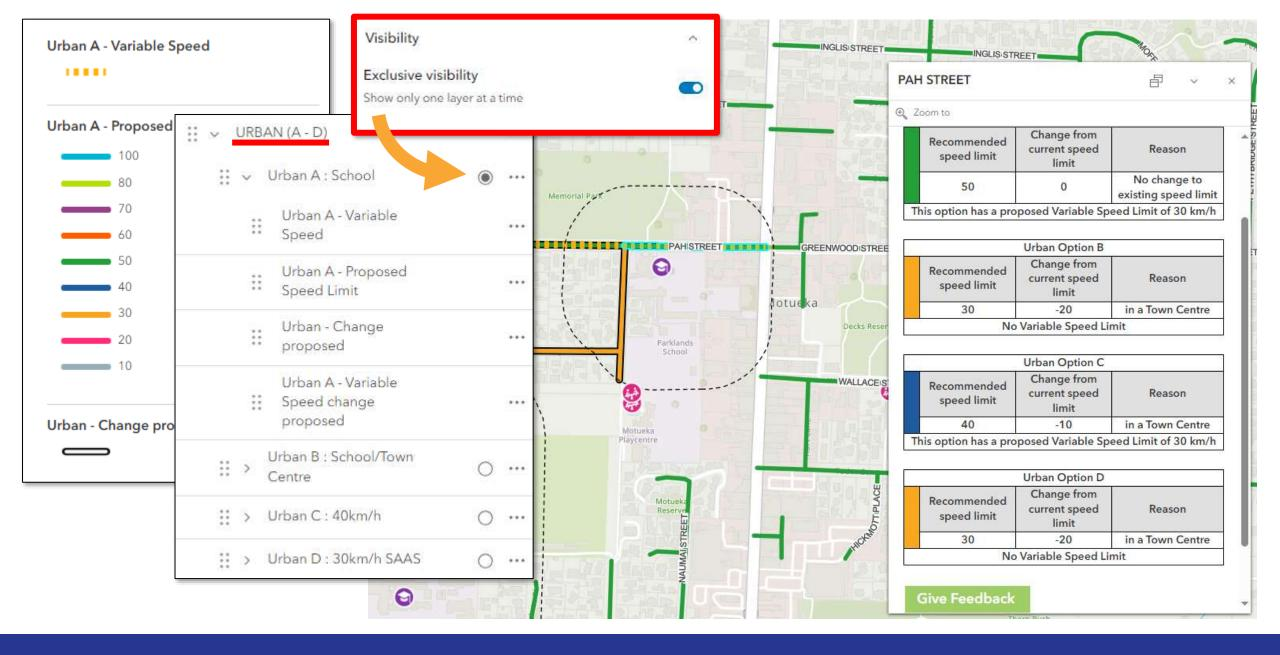






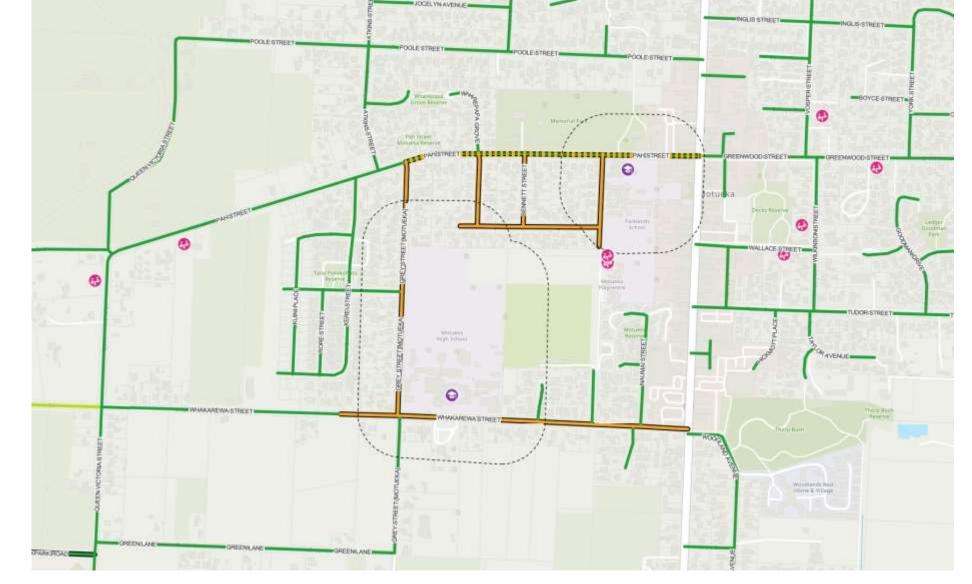














Basic Instant App



### Products



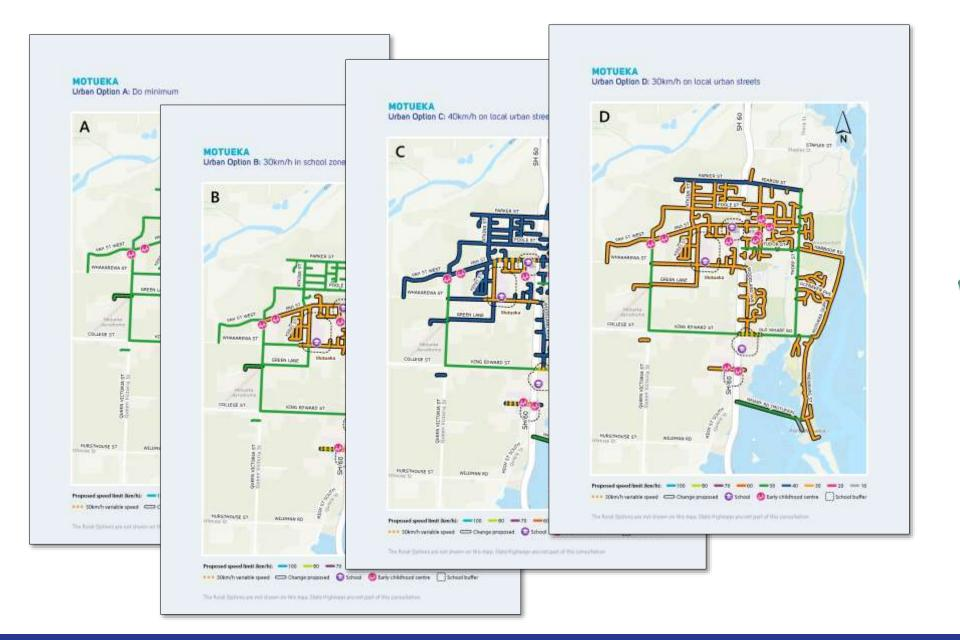






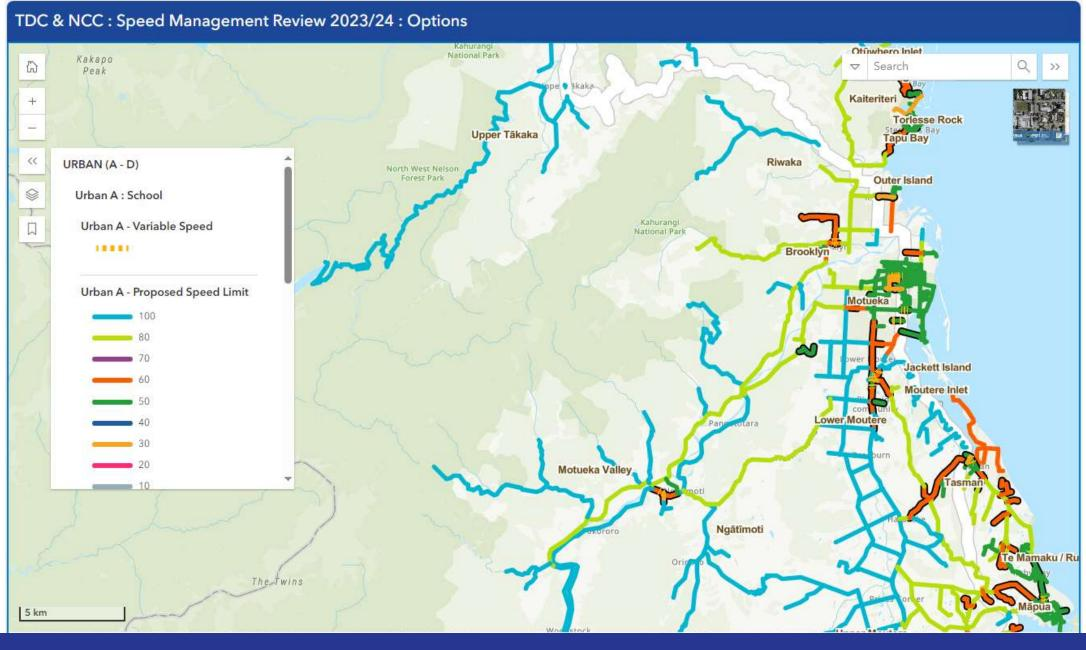
**PNGs** 











# shape.tasman.govt.nz/speed-review

### Jane Murray Tasman District Council



