

Driving Miss Delay: Measure VKT instead


Lewis Thorwaldson

Lthorwaldson@mrcagney.com

Tuesday 11 May, 2021

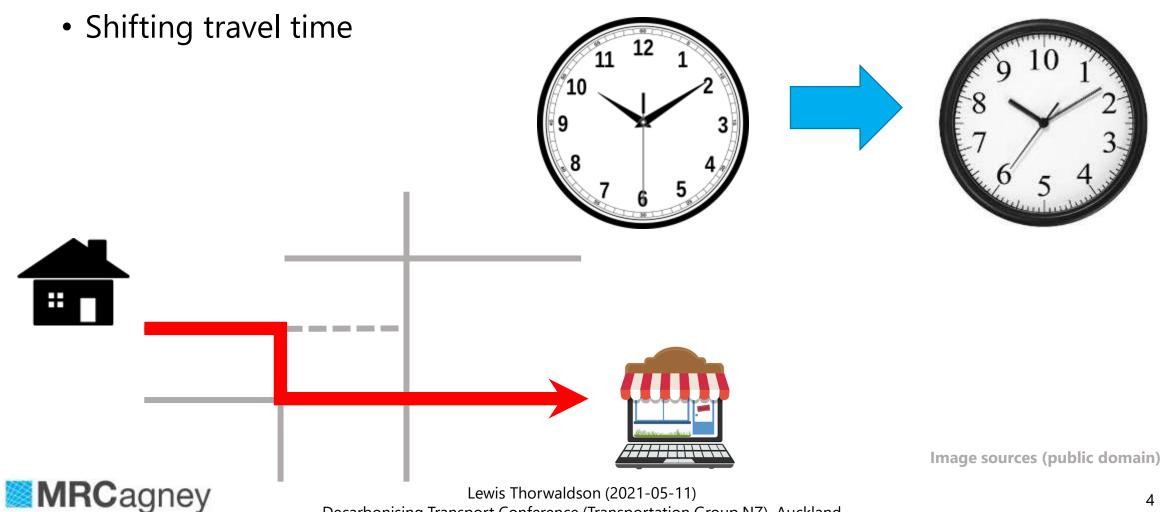








Diverted traffic (no increase in Vehicle-km Travelled – VKT)



Decarbonising Transport Conference (Transportation Group NZ), Auckland

- Diverted traffic (no increase in Vehicle-km Travelled VKT)
 - Shifting travel time
 - Changing route



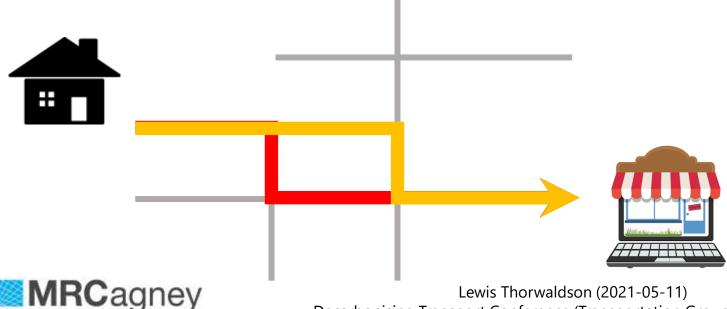


Image sources (public domain)

- Diverted traffic (no increase in Vehicle-km Travelled VKT)
 - Shifting travel time
 - Changing route
 - Changing destination

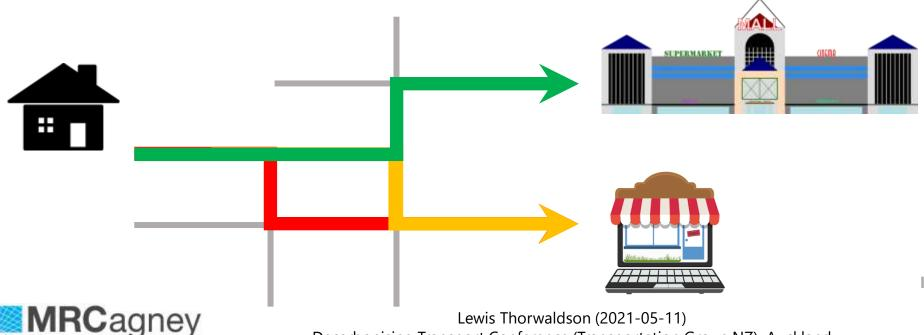




Image sources (public domain)

- Induced travel (increasing VKT)
 - Mode shift to car

MRCagney




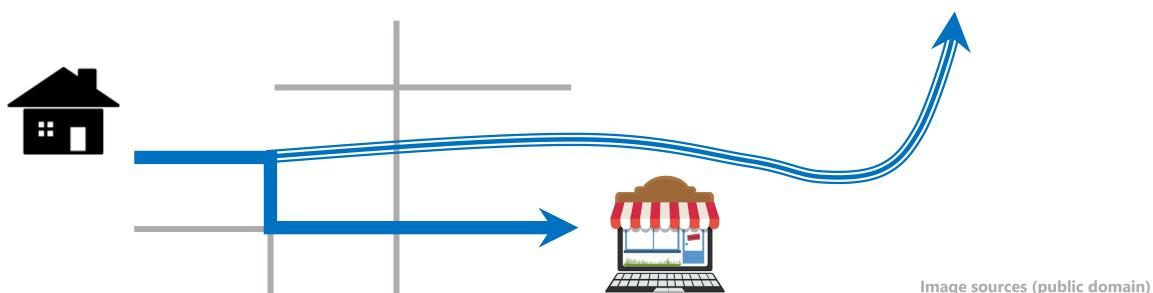


Image sources (public domain)

- Induced travel (increasing VKT)
 - Mode shift to car
 - Driving further

MRCagney

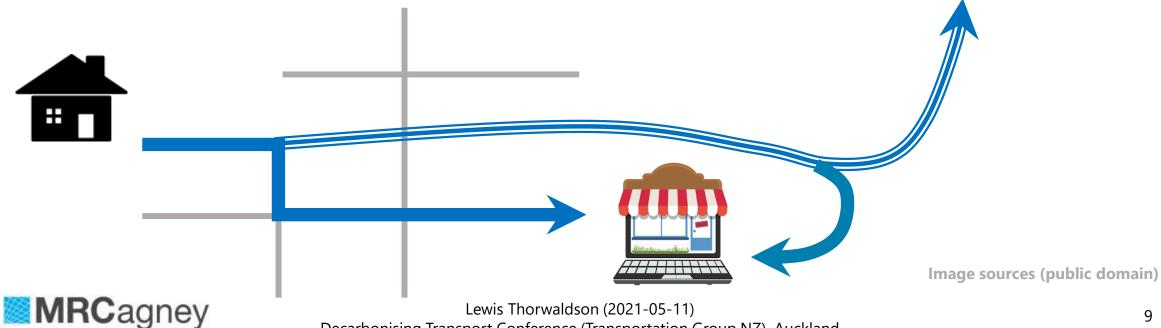


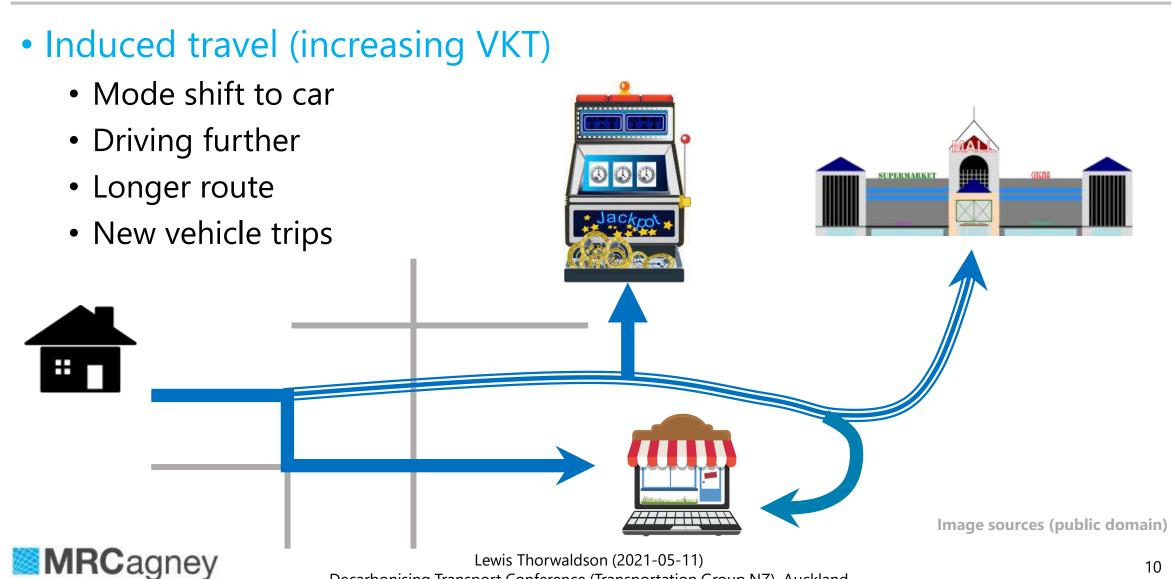


Induced travel (increasing VKT)

- Mode shift to car
- Driving further
- Longer route







Decarbonising Transport Conference (Transportation Group NZ), Auckland

- Increasing Vehicle-Kilometres Travelled (VKT) leads to:
 - Increased GHG / pollutant emissions
 - VKT used as proxy metric for GHG emissions







- Increasing Vehicle-Kilometres Travelled (VKT) leads to:
 - Increased GHG / pollutant emissions
 - VKT used as proxy metric for GHG emissions
 - Increased traffic DSIs










- Increasing Vehicle-Kilometres Travelled (VKT) leads to:
 - Increased GHG / pollutant emissions
 - VKT used as proxy metric for GHG emissions
 - Increased traffic DSIs
 - Reduced physical activity







- Increasing Vehicle-Kilometres Travelled (VKT) leads to:
 - Increased GHG / pollutant emissions
 - VKT used as proxy metric for GHG emissions
 - Increased traffic DSIs
 - Reduced physical activity
 - Mental health impacts (Wild, et al., 2021)











- New barriers to non-car modes
 - Bus stops pushed away from intersections => reduced walking catchment





- New barriers to non-car modes
 - Bus stops pushed away from intersections => reduced walking catchment
 - Widerstreets => more difficult / dangerous to cross





- New barriers to non-car modes
 - Bus stops pushed away from intersections => reduced walking catchment
 - Widerstreets => more difficult / dangerous to cross
 - More continuous traffic flow => fewer gaps for crossing





 Increased traffic across network

=> Impacts to PT, walking, cycling elsewhere





What about electric?



Source: Public Domain by pixabay.com/users/mysticsartdesign-322497/



What about electric?

Community Goals	Cleaner Vehicles 💌	Vehicle Travel Reductions
Total Vehicle Travel	Increased	Reduced
Congestion reduction	Worse	Better
Roadway cost savings	Worse	Better
Parking cost savings	Worse	Better
Consumer savings and affordability	Mixed	Better
Traffic safety	Worse	Better
Mobility options for non-drivers	Worse	Better
Energy conservation	Better	Better
Pollution reduction	Better	Better
Physical fitness and health	Worse	Better
More compact development	Worse	Better
Source: Litman (2020) https://www.vtpi.org/wwclimate.pdf		



Build for traffic...

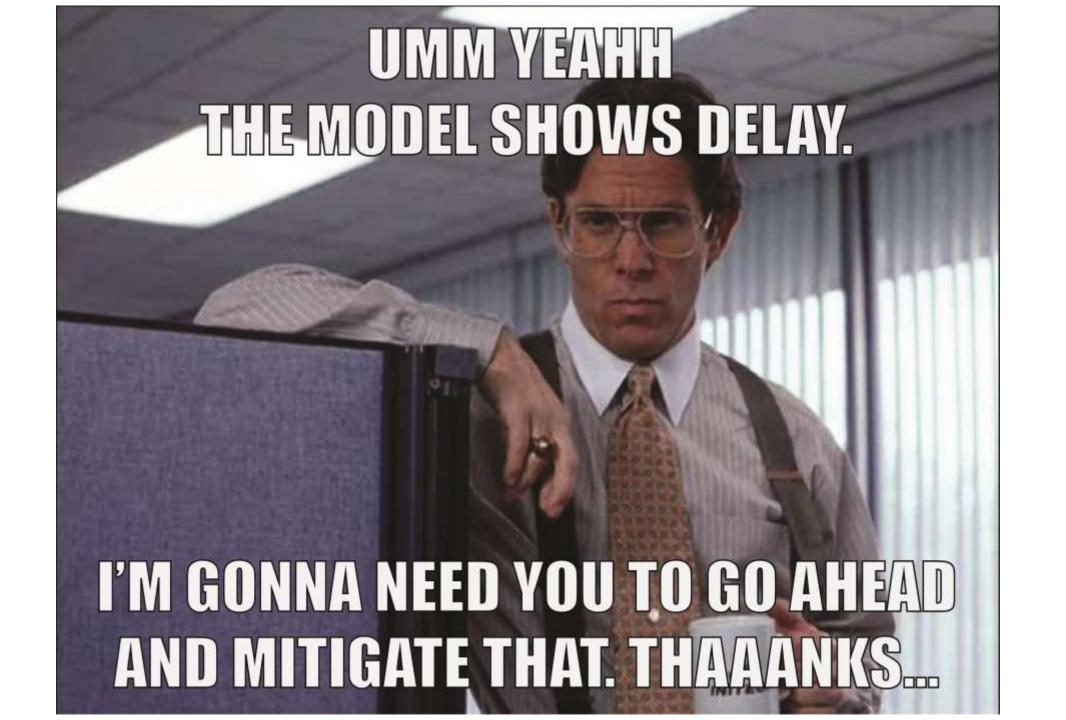






Image Source: https://at.govt.nz/media/1980686/urban-street-and-road-design-guide.pdf





Mitigating General Traffic Delay (LOS)

Increasing capacity



Image Source: (1) https://www.flickr.com/photos/haljackey/6176716557 (https://creativecommons.org/licenses/by-sa/2.0/)



Mitigating General Traffic LOS




Image Source: (2) Public domain https://creativecommons.org/publicdomain/zero/1.0/



Mitigating General Traffic LOS

Increasing capacity

More driving

Less PT, walking & cycling








Image Source: (3) https://www.flickr.com/photos/osipovva/24010849888 https://creativecommons.org/licenses/by/2.0/





But It's the Driving!!

VKT is the environmental impact!

NOT

Delay to:



Image Source: (2) Public domain https://creativecommons.org/publicdomain/zero/1.0/






Integrated Transport Assessment (ITA)

- ITA guidance intention
 - => multi-modal assessment
- But only provides vehicular LOS as means to measure.

'Developments which are not aligned with planned and funded infrastructure should identify what methods will be used to achieve delivery of the necessary infrastructure via private means, or changes should be made to the proposal to reduce the scale of investment needed.'





What's the solution?

STREETSBLOG CAL

State Capitol Updates / Active Transportation Program / Transportation Fundin Cap-And-Trade / Legislation / Climate Change / Bicycling

California Planners Have Already Been Swapping VMT for LOS

"Level of Service may not be as ingrained in local planning practice as generally assumed"

By Melanie Curry | Dec 4, 2019 | 5 COMMENTS

THIS POST IS SUPPORTED BY GJEL



What's the solution?

STREETSBLOG CAL

State Capitol Updates / Active Transportation Program / Transportation Fundin Cap-And-Trade / Legislation / Climate Change / Bicycling

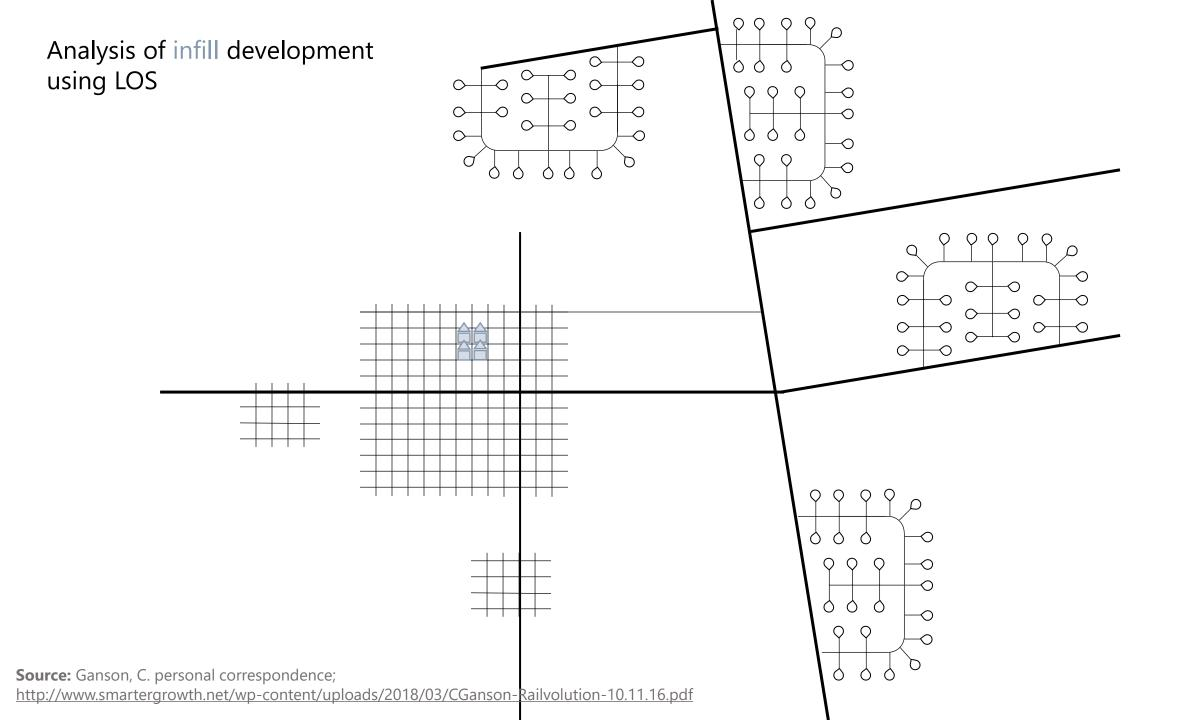
California Planners Have Already Been Swapping VMT for LOS

"Level of Service may not be as ingrained in local planning practice as generally assumed"

By Melanie Curry | Dec 4, 2019 | 5 COMMENTS

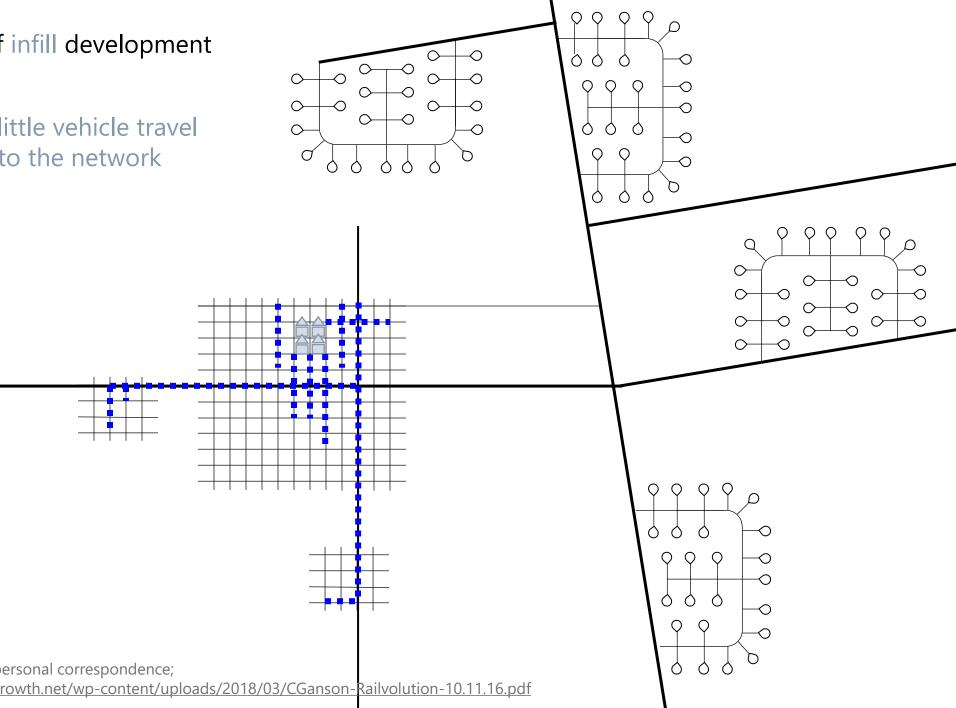
THIS POST IS SUPPORTED BY GJEL





Analysis of infill development using LOS

Relatively little vehicle travel loaded onto the network

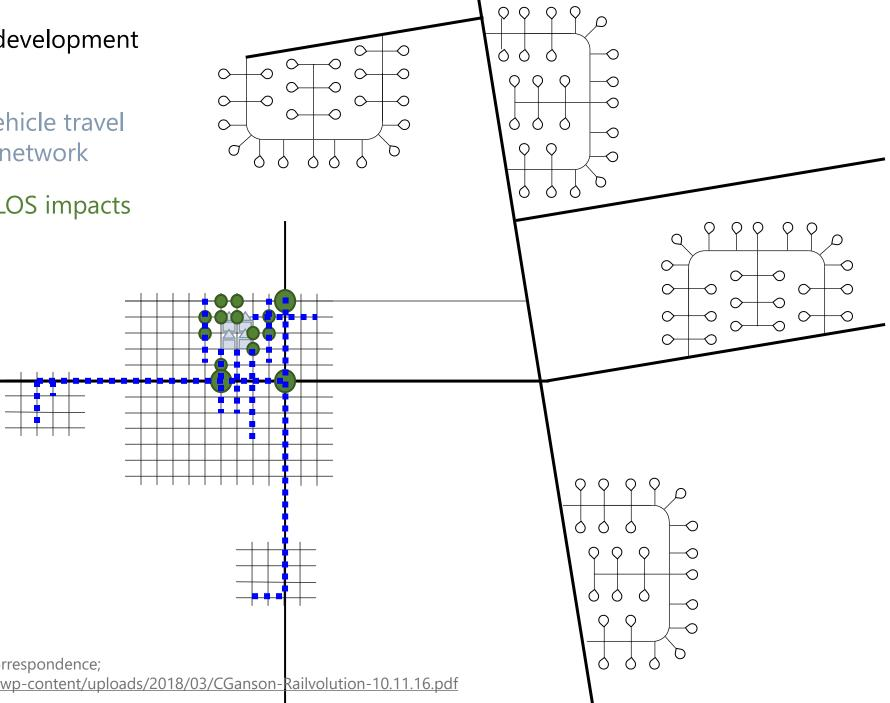


Source: Ganson, C. personal correspondence;

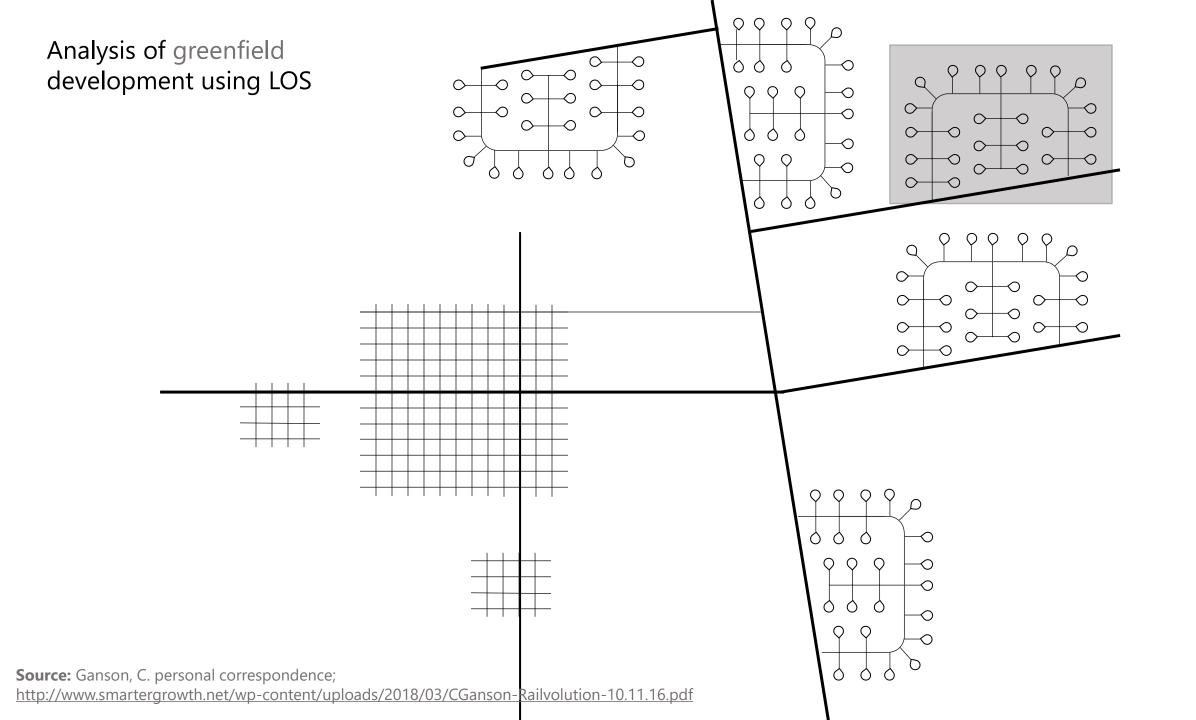
Analysis of infill development using LOS

Relatively little vehicle travel loaded onto the network

...but numerous LOS impacts

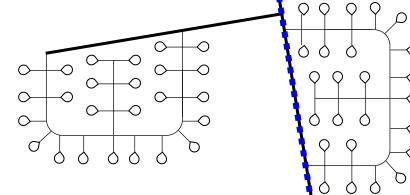


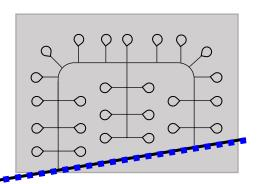
Source: Ganson, C. personal correspondence;

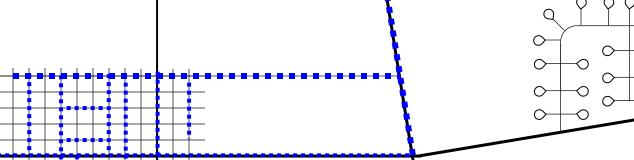


Analysis of greenfield development using LOS

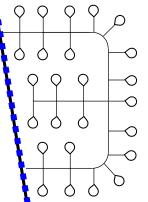
Typically three to four times the vehicle travel loaded onto the network relative to infill development









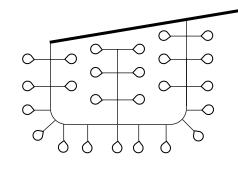


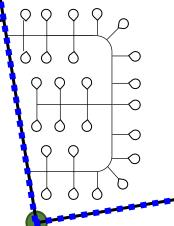
Source: Ganson, C. personal correspondence;

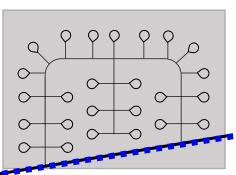
Analysis of greenfield development using LOS

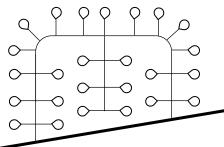
Can be three to four times the vehicle travel loaded onto the network relative to infill development

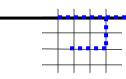
...but relatively few LOS impacts





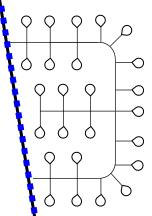






Traffic generated by the project is disperse enough by the time it reaches congested areas that it doesn't trigger LOS thresholds, even though it contributes broadly to regional congestion.





Source: Ganson, C. personal correspondence;


Lee & Handy (2018)



Contents lists available at ScienceDirect

Research in Transportation Business & Management

journal homepage: www.elsevier.com/locate/rtbm



Leaving level-of-service behind: The implications of a shift to VMT impact metrics

Amy E. Lee*, Susan L. Handy

Institute of Transportation Studies, University of California at Davis, 1 Shields Avenue, Davis, 95616 CA, United States

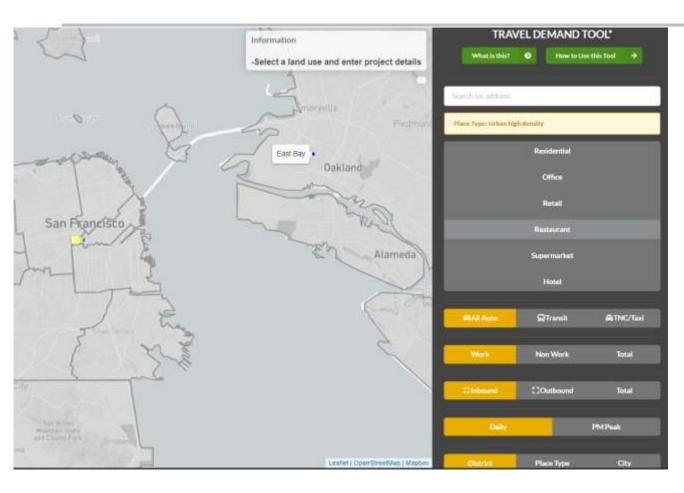


Lee & Handy (2018)

- Compared 3 developments using VKT & LOS metric
 - LOS metric → \$\$\$ roadway capacity mitigations
 - Further encourage driving
 - More barriers to PT, walking & cycling
 - Possible outcomes (developer):
 - Reduce number of units
 - Increase \$\$
 - Abandon project

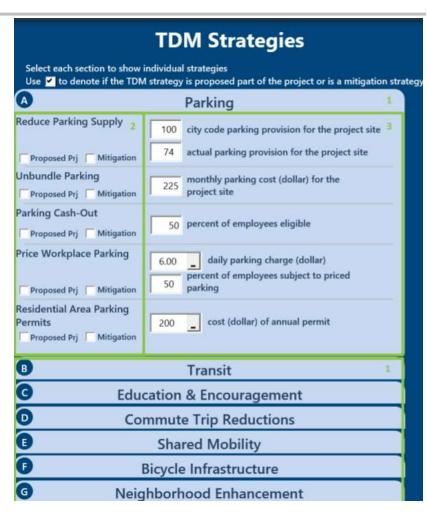


California VKT



San Francisco





Los Angeles

Would NOT Preclude Capacity Projects

- First look to reduce driving
- Need to include impacts of induced demand
 - Delay reduction benefits cannot be projected far into future
 - Increased VKT counted as a disbenefit
 - Increased VKT considered as environmental impact requiring mitigation

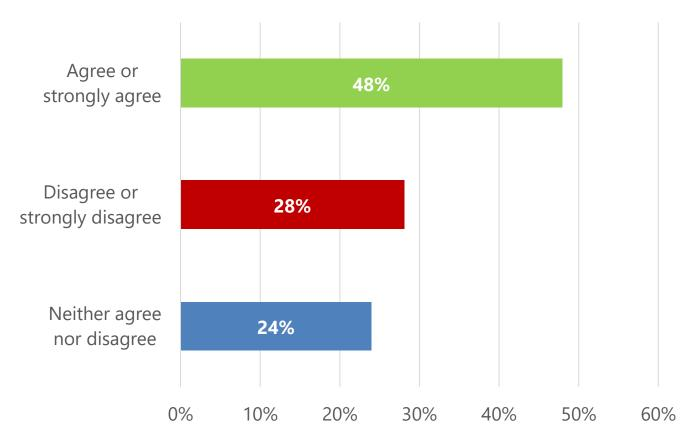
Image Source: https://creativecommons.org/licenses/by/2.0/



Survey of New Zealand Practitioners

"LOS outputs from traffic modelling undermine goals for safe, sustainable cities."

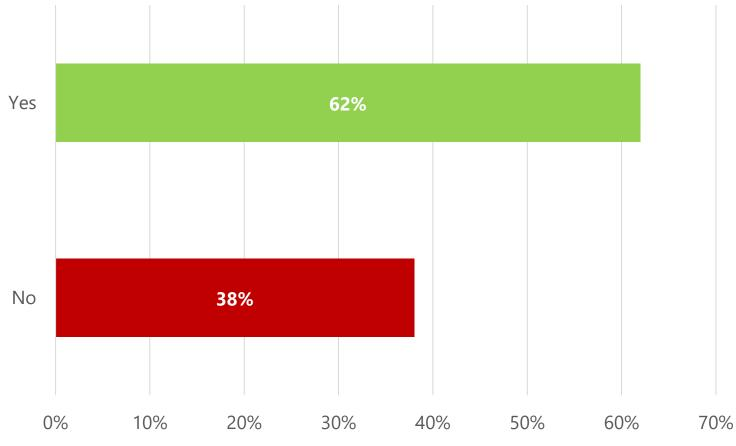
$$N = 121$$





Survey of New Zealand Practitioners

Do you think that would be a good thing for New Zealand transport sector to use the metric of reducing vehicle-kilometres travelled (VKT) to calculate a transport project's benefits, instead of motor vehicle LOS?





What's next?





Lewis Thorwaldson (2021-05-11)
Decarbonising Transport Conference (Transportation Group NZ), Auckland

DRIVING MISS DELAY: VKT for URBAN DEVELOPMENT

THANK YOU!

Lewis Thorwaldson

Ithorwaldson@mrcagney.com



Selected Additional Resources

- THORWALDSON, L. (2020). LOS-less Planning, VKT for Equitable Outcomes https://az659834.vo.msecnd.net/eventsairaueprod/production-harding-public/8cc0018e551f4ea3bc001538654ce9e0
- California Governor's Office of Planning & Research: Transportation Impacts http://www.opr.ca.gov/ceqa/updates/sb-743/
- GANSON, C. (2016). Shifting from LOS to VMT in California presentation http://www.smartergrowth.net/wp-content/uploads/2018/03/CGanson-Railvolution-10.11.16.pdf
- Victoria Transport Policy Institute. (1998-2021). Generated Traffic & Induced Travel https://www.vtpi.org/gentraf.pdf
- Braess' Paradox (when adding roads to congested network slows traffic) https://en.wikipedia.org/wiki/Braess%27s paradox
- LEE, A.E. and HANDY, S.L. (2018). Leaving level-of-service behind: The implications of a shift to VMT impact metrics https://doi.org/10.1016/j.rtbm.2018.02.003
- DURANTON, G. and TURNER, M.A (2011). The Fundamental Law of Road Congestion: Evidence from US Cities, *American Economic Review*, 101 (6): 2616-52.

Lewis Thorwaldson

