Water Streets:

Transport infrastructure to make space for water

Ed Clayton, Stu Farrant MORPHUM ENVIRONMENTAL

Overview

- **☐** Historical Context
- ☐ Urban Stream Syndrome
- ☐ Three Levers to Improve our Water Quality
- ☐ A Streetscape that Makes Space for Water
- ☐ An Ecological Build Zone?







HISTORICAL CONTEXT

Historical context

- Geologically young
- Tectonically active
- Erosion from water
- Important resource





Historical context

- Colonization
- Urban streams as sewers
- Urban 'development'
- Lost connections



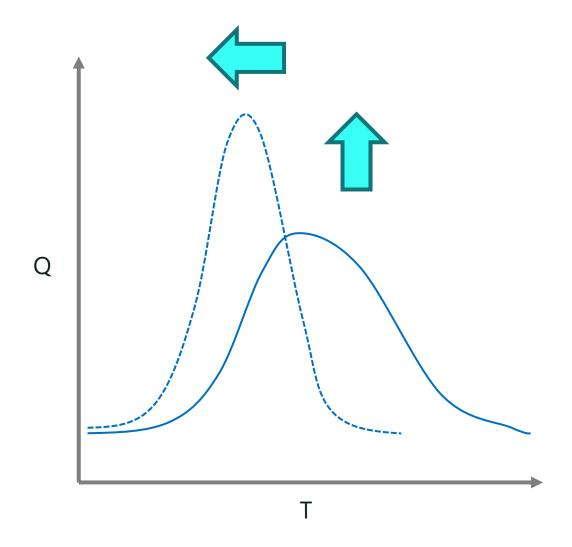




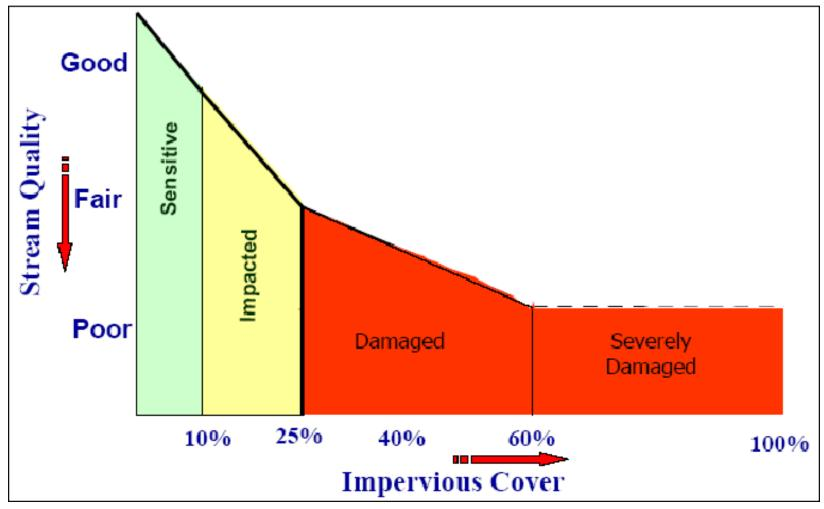
URBAN STREAM SYNDROME

Urban Stream Syndrome

- Increased impervious surfaces
- Increased riparian connection
- Increased stream power
- Increased temperature
- Faster flows, higher flood peaks
- Altered channel morphology
- Increased nutrient and contaminant concentrations



Urban Stream Syndrome



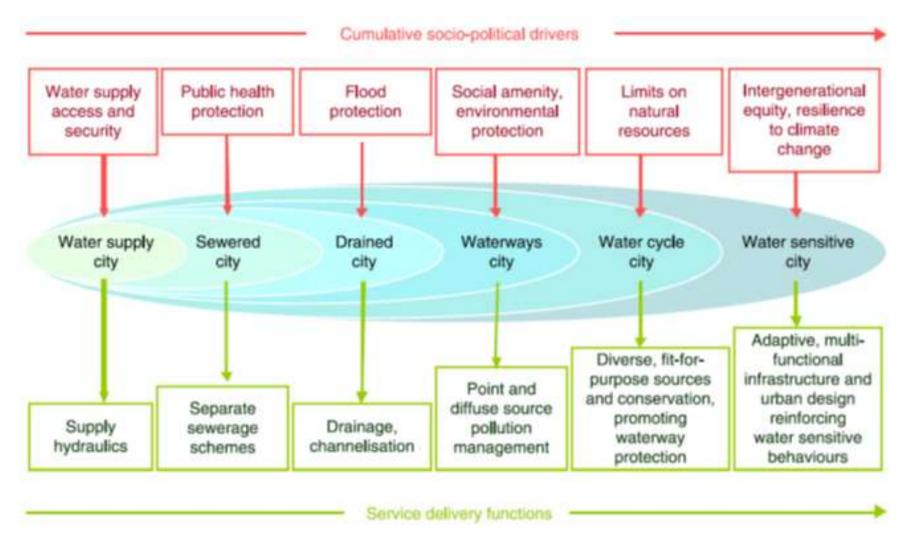
Source: Center for Watershed Protection, 2003





THREE LEVERS TO IMPROVE OUR WATER QUALITY

Water Sensitive Cities



Ecological Net-Gain

- RMA uses biodiversity offsetting
 - "Least Worst"
 - Biodiversity decline
- Ecological Net-Gain
 - Measurable improvement
 - Infrastructure design goals





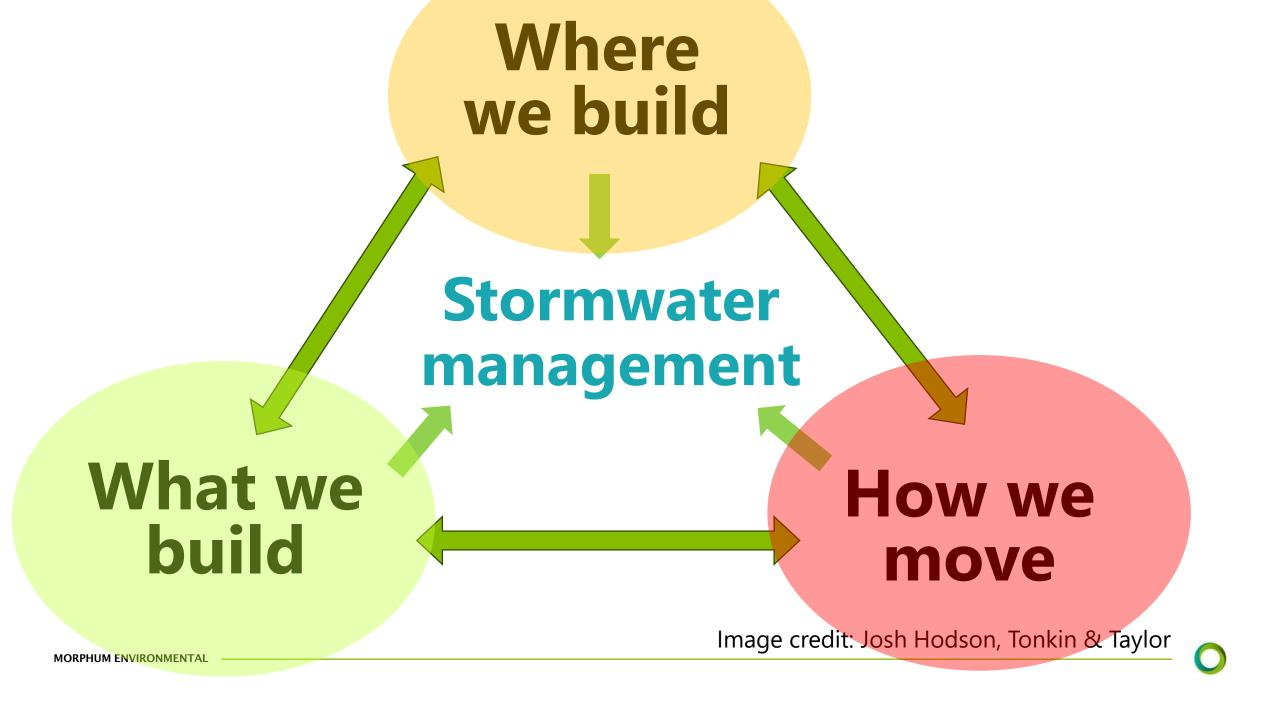
Te Mana o te Wai

- Three priorities for freshwater
 - 1. The health and well-being of water;
 - 2. The health needs of people; and
 - 3. The social, economic and cultural well-being of people and communities.
- Those with authority must prioritize (improving and enhancing where required) the health of waterways now and into the future to ensure the needs of future generations are sustained





A STREETSCAPE
THAT MAKES
SPACE FOR
WATER



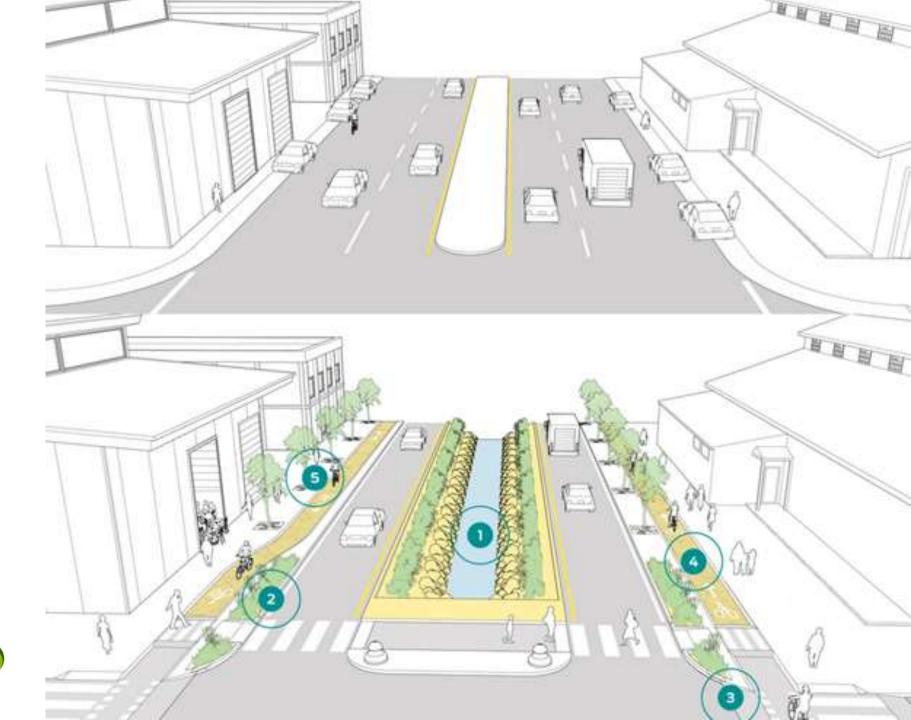
Making space for water

- What value do we assign to stormwater?
- Conflict with legislated requirements under the LTA?
 - Water quality only considered as a regulatory requirement
 - Separation between different agencies
- Nuisance to non-potable resource
 - Sportsfield irrigation capture
 - Street cleaning
 - Commercial washdown uses



NACTO "stormwater greenway"

- 1. Daylighted channel
- 2. Kerbside green infrastructure
- 3. Raised pedestrian crossings
- 4. Bike paths with permeable paving
- 5. Trees for rainfall interception and shading



Copenhagen "cloudburst"

- Center running swale
- Tree pits and raingardens
- Raised pedestrian crossings
- Infiltration only, no direct connections
- High intensity rainfall directed to the center



Rain Event Handled within Multi-Functional Tools including Urban-Creek, Retention Boulevard, and Boulevard







Rescaping our streets?

- Cheonggyecheon, Seoul
- Opened 2005
- Reduced traffic into central city
- Improved traffic flow
- Average temperature decrease 3.6°C





Rescaping our streets?

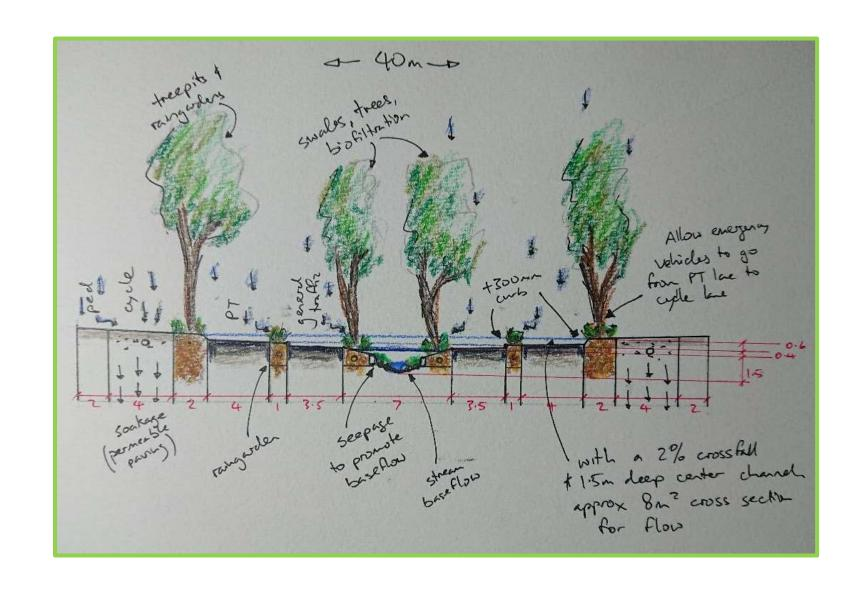
- Credit: DCM Urban Design
- Kent and Cambridge Terraces, Wellington





Rescaping our streets?

- Allow baseflow back to the surface
- General traffic lanes allowed to flood
- Emergency vehicles can use PT and cycle ways
- Biofiltration to small pipes, seepage to stream







AN ECOLOGICAL BUILD ZONE?

Roots in the Sky, Fabrix & Sheppard Robson Architects

Ecological Build Zone

- Expand the scope of Water Streets to the entire catchment
- Reward green infrastructure with bonus development rights
 - Intensive green roof with trees and public access
 - Extensive green roof
 - External green walls
- Floodable pocket parks







