OFC!

"Welcome to one of the CMHC. You'll be part of the PAC and the CC clinic. You'll have IA's on Wed Occasionally you'll cover **URS in GCC.**"

ACRONYMS

ACE Auckland City Environments

ACR Arts, Community and Recreation Services

ADS Advance Direction Sign (large white text on blue background)

ACC Auckland City Council
ARC Auckland Regional Council

ARTA Auckland Regional Transport Authority
ATMS Auckland Traffic Management System
BYL Broken Yellow Line (Marking a NSAAT)



DIAG Disabled Advisory Group IT Information Technology

LATM Local Area Traffic Management

NSAAT No Stopping At All Times parking restriction

NZTA New Zealand Transport Agency

RAMM Road Assessment Maintenance Management System

RFS Request For Service

RRPM Raised Reflectorised Pavement Markers

RTIS Real Time Information Signage

SCATS Sydney Co-ordinated Adaptive Traffic System

SIDRA Signalised and unsignalised Intersection Design and Research Aid

SMS Safety Management System

STU Strategic Traffic Unit (traffic police)

TGSI Tactile Ground Surface Indicators (hazard and directional tiles)

TMU Traffic Management Unit (traffic signal control)
TUL Transport and Urban Linkage committee

VPIS Variable Passenger Information Sign

YFB sign Yellow Finger Board sign

vpd Vehicles per day

aadt Average annual daily traffic RCA Road Controlling Authority LGA Local Government Act TA Territorial Authority

TSAO Transport Safety, Assets and Operations TIDG Transport Infrastructure Delivery Group **ACRONYMS**

APPROVED: SSUE A 2008/0003

Auckland Transport Glossary

Auckland Transport Glossary		ssai y						
Acronym								
Α	В	D	G	LGA	NPC	PHR	RLTP	TGPPP
AAA	BCA	DA	Gateway Review	LGACA	NPV	PID	RLTS	TIGA
AADT	BCR	DC	GETS	LOS	NTC	PIDs	RMA	TINs
ACN	BRT	DBC	GPS	LTA98	NZEECS	PINs	ROI	TSS
ACPL	BT	DNZ	GWRC	LTCCP	NZRPG	POSG	RoNS	U
ADL/ADC	BTN	DSC	Н	LTMA	NZRC	PP	RoR	UCF
ADK/ADB	C	DSI	HCV	LTP	NZRC Act	PPL	RPTP	UFB
AEE		dVac	HED	LVT	NZS	PPP	RRSP	UP
AIAL	CAA	E	HLC	М	NZTA	PSC	RUB	V
AIFS		e-BRT	HRC	MBIE	NZTTL	PTMA	RTPIS	VoT
AMETI	CAREY	EC	HNO	MCA	NZTS	PTOM	S	VPD
AMP	CAPEX	EEM	HPO	MCV	0	PV	SA/SX	VTM
ANOP	CBD	ELT	. 1	MEP	ONRC	PWA	SAR	W
APB&B	CCMP	EMU	IBC	MMEWS	P	Q	SH(#)	WDA
APTN	CCFAS2	EWC	IFA	MoJ	PAUP	QES	SHA	WEBs
ARGS	CCO	EWL	IFRS	MoT	P2W	QTN	SMT	WEIs
ARPS	CCPZ	F	IM	MSQA	P+R	R	SOI	X
ATCOP	CFS	FAR	ITP	N	PC(#)	RAG	SQP	XRB
ATMS	CLAN	FLIP	IPSAS	NBI's	PBE	RAMM	STE	
ATOC	CMP	FTN	IV&V	NLTF	PBM	RCM	STIG	
711.00	CPI	FN32	J	NLTP	PCG	RDC	SWAMMCP	(A7)
	CPTED	FYR	JTOC	NOP	PCI DSS	RFI	<u>T</u>	
	CTN	FYRR	L	NoR	PCM	RFP	TA	Aucklan
	CRL		LCV	NORSGA	PHR	RFT	TAAG	Transpol An Auckland Council Organisal
	UKL		LED				TFA	Ī

How do we engage with citizens in accessible, neutral, and safe environments for all to feel welcome?

How do we utilize citizen / customer input towards implementing effective solutions together?

- Know your customer For meetings, be thoughtful of time & location.
- Consider children as constructive informed experts.
- When organizing capacity building or information sessions understand that knowledge is being shared both ways.

Be Creative - Be Intentional - Be Playful



Transport Outcomes Framework
Ministry of Transport

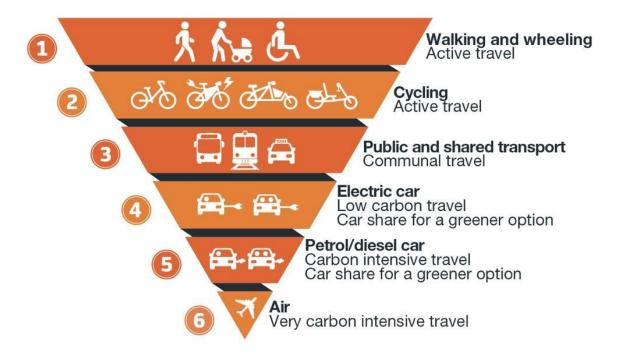
Waka Kotahi (New Zealand Transport Agency) support the adoption of the definition of Infrastructure from the Resource Management Act 1991

Which include structure for transport on land by cycleways, rail, roads, walkways, or any other means.

LOW CARBON TRANSPORT HIERARCHY




ENCOURAGING SUSTAINABLE TRAVEL TO REDUCE EMISSIONS





Reported Crashes, 2013-2023

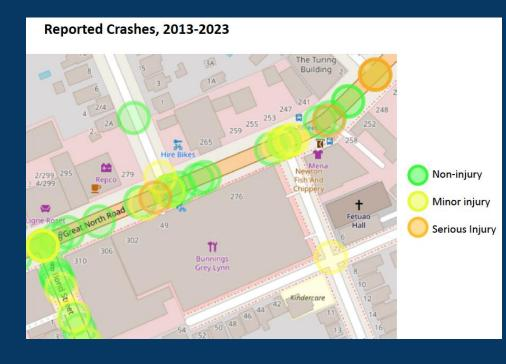
Bike and Pedestrian Involved




Reported Crashes 2013-2023

Along walking and cycling route to Newton Central School


































Marist School Herne Bay principal Louise Campbell said Pryde was far from the only parent with concerns. Around two-thirds lived within cycling distance, but many had shared their safety worries with both her and Auckland Transport.

She had talked to the organisation about solutions, such as a pedestrian crossing or electronic signs warning motorists they were in a school zone.

Auckland Transport responded by sending engineers to assess the school, but the only action that had been taken was to paint two white lines at the entrance to the school, Campbell said.



















Free childcare - activities - hot drinks



























MARKER ON CROSSINGS

Test By School Pupils

"The Press" Special Service

AUCKLAND, Nov. 20:

The first New Zealand trial cone markers to increase the safety of children using pedestrian crossings was made recently by pupils of Newton Central School.

A yellow cone of sponge rubber topped with a red flag was placed in the middle of a Great North road cross-

The reactions of drivers to the marker were observed by traffic officers, teachers, school committee members, and others concerned with road safety.

ing while school patrols were

on duty.

The placing of the marker to give drivers ample and unmistakable warning of school patrols was suggested by Mr A. K. Greves, a representative of school committees on the New Zealand Road Safety Council. The council approved a trial of the marker and is expected to recommend its adoption on a national scale if it proves effective.

MARKER ON CROSSINGS Press VOLUME C, ISSUE 29676 21 NOVEMBER 1961, PAGE 4

Digitised in partnership with Christchurch City Libraries

credit: Stuff Limited



Ask us a PT related question ••

Type something...





Ask us a PT related question ••

Type something...

Our answers 👉

Ask us a PT related question 33

what is PT

Public Transport.
We're sorry we should stop using acronyms!

Ngā mihi Thank you

Places for Good

"Pride in Place"



Email: <u>placesforgood@gmail.com</u> Social media: @placesforgood